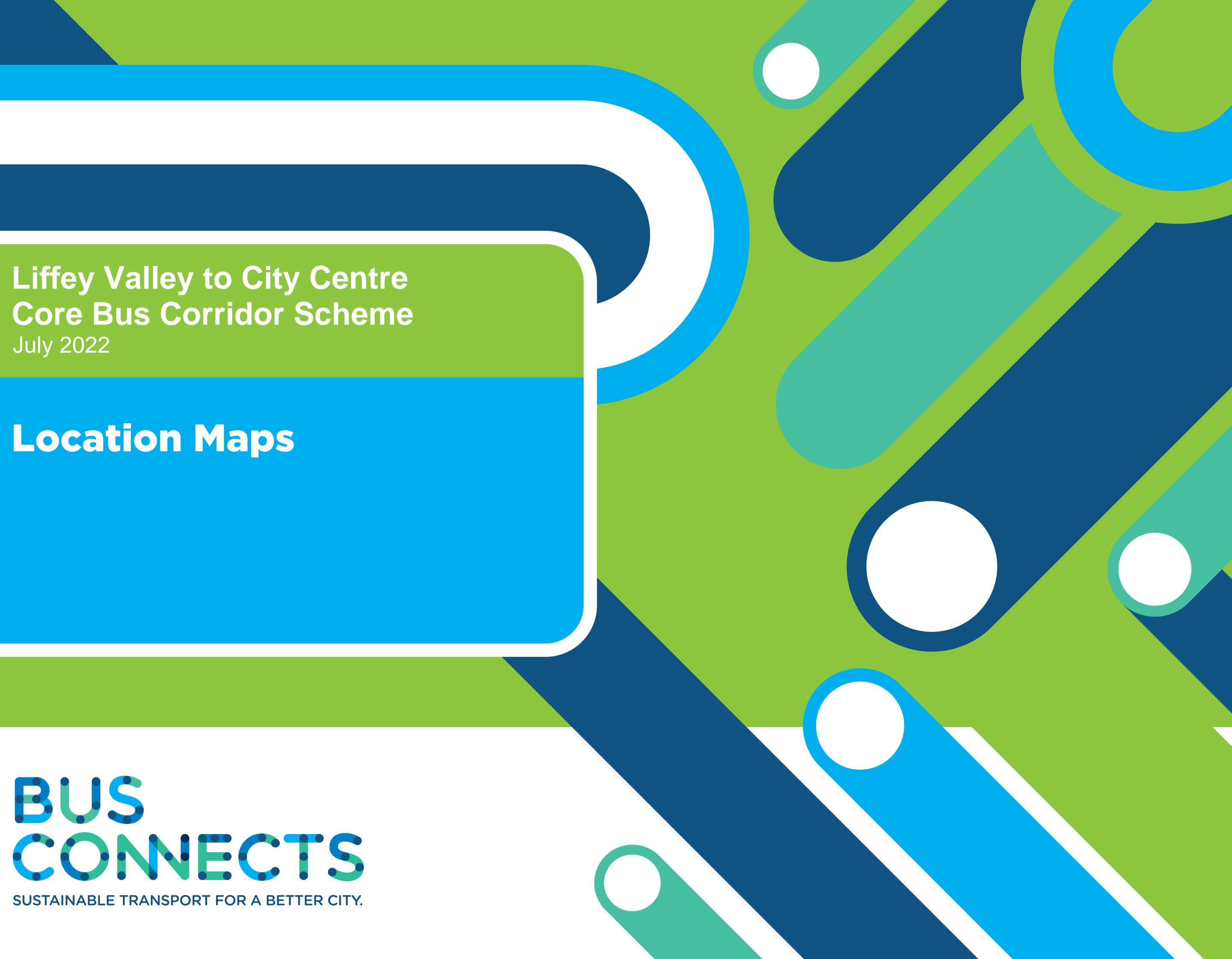
July 2022



CONTENTS

Site Location Map and Site Location Plan

General Arrangement









BUSCONNECTS DUBLIN CORE BUS CORRIDORS INFRASTRUCTURE WORKS

DRAWING SERIES NUMBER(S)

BCIDB-JAC-SPW_IX-0007_XX_00-DR-CR-0003 BCIDB-JAC-SPW KP-0007 XX 00-DR-CR-0001 BCIDB-JAC-SPW_ZZ-0007_XX_00-DR-CR-0010 to 0014

© National Transport Authority (NTA) 2022. This drawing is confidential and the copyright in it is owned by NTA. This drawing must not be either loaned, copied or otherwise reproduced in whole or in part or used for any purpose without the prior permission of NTA. This drawing is to be used for the design element identified in

the titlebox. Other information shown is to be considered indicative only. The drawing is to be read in conjunction with all other relevant design drawings. O.S. data used for plans are printed under © Ordnance Survey

Ireland Government of Ireland. All rights reserved. Licence Number 2022/OSi_NMA_180 National Transport Authority. All elevations are in metres and relate to OSi Geoid Model (OSGM15) Malin Head. All Co-ordinates are in Irish

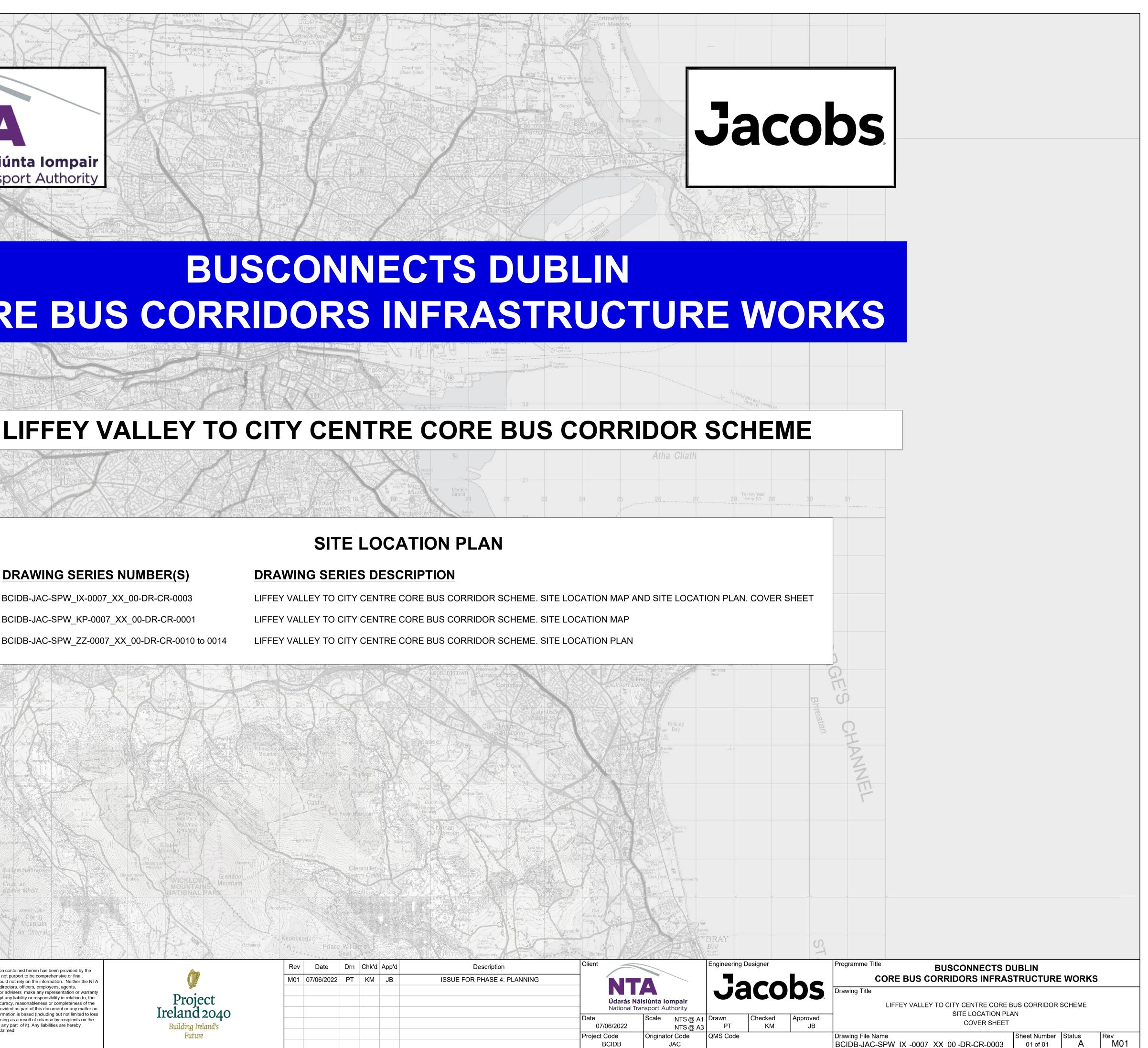
d. Information concerning the position of apparatus shown on this drawing is based on drawings supplied by the utility owners and/or the utility works contractor, whilst every care has been taken in the preparation of this drawing, positions should be taken as approximate and are intended for general guidance only and no representation is made by the NTA as to the accuracy, completeness, sufficiency or otherwise of this drawing and the position of the apparatus. The information contained herein does not purport to be comprehensive or final as the apparatus is subject to being altered and/or superceded. Recipients should not rely on this information. Any liabilities are hereby expressly disclaimed.

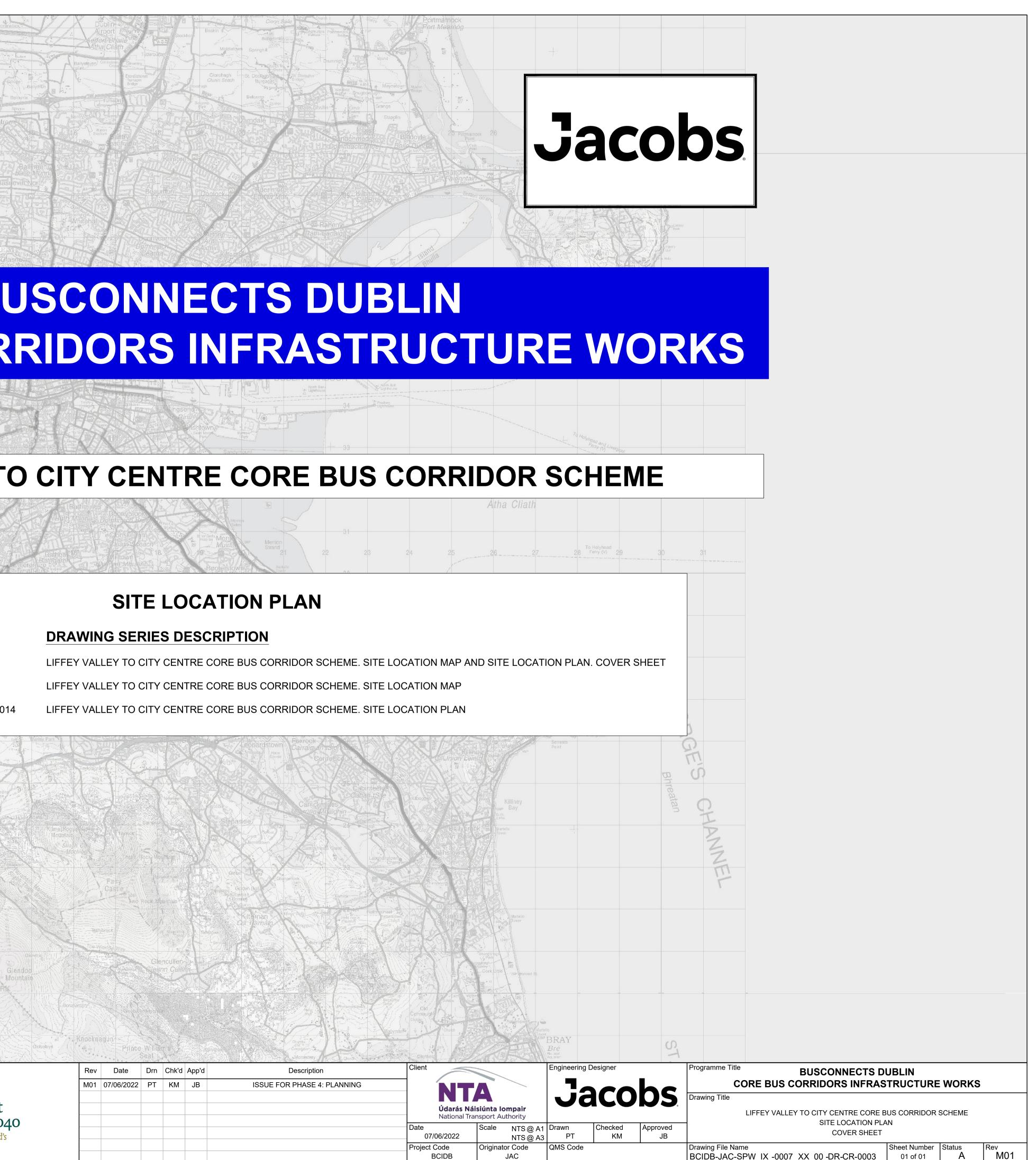
Transverse Mercator Grid (ITM) as defined by OSi active local e.

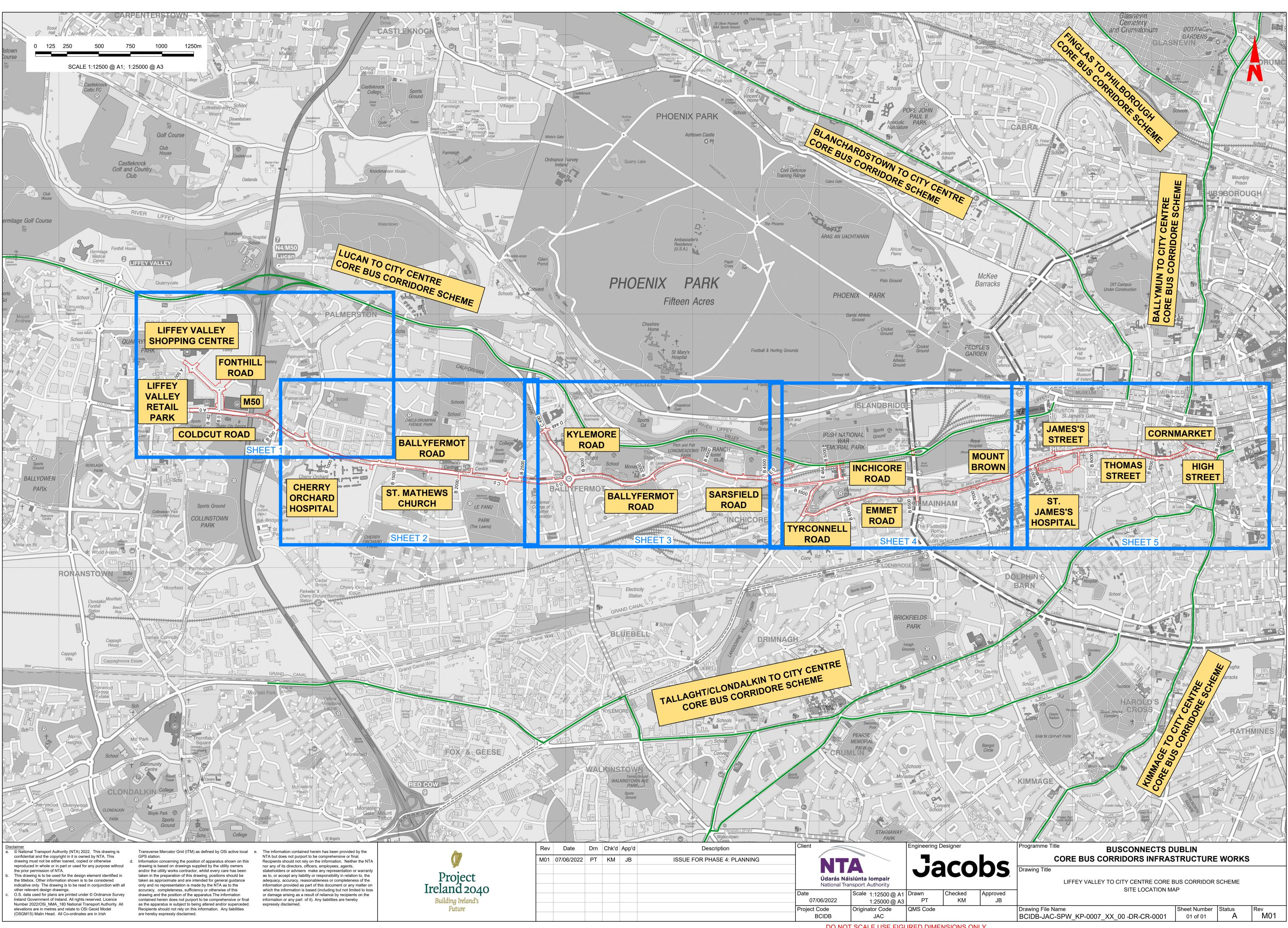
GPS station.

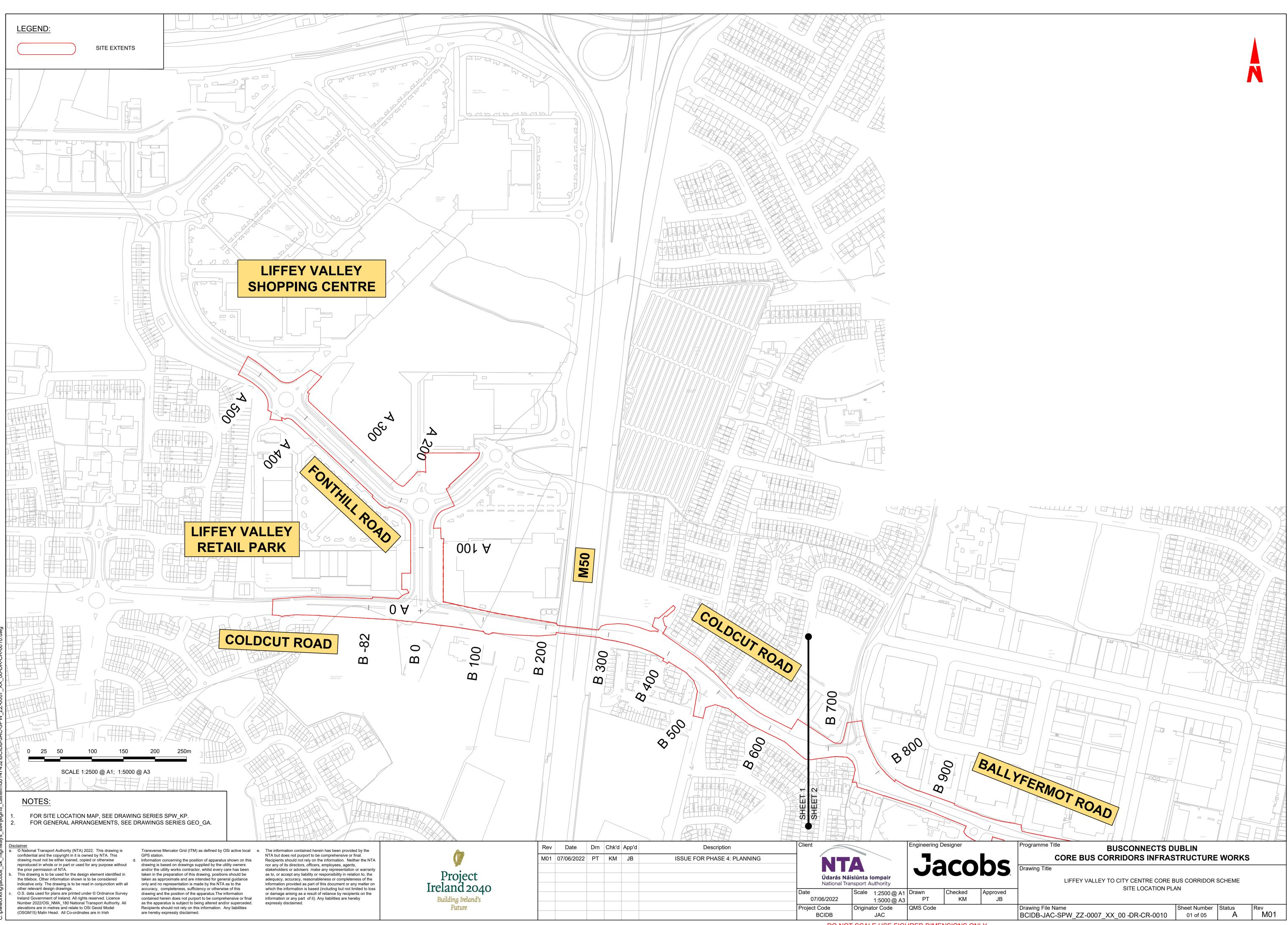
The information contained herein has been provided by the NTA but does not purport to be comprehensive or final. Recipients should not rely on the information. Neither the NTA nor any of its directors, officers, employees, agents, stakeholders or advisers make any representation or warranty as to, or accept any liability or responsibility in relation to, the adequacy, accuracy, reasonableness or completeness of the information provided as part of this document or any matter on which the information is based (including but not limited to loss or damage arising as a result of reliance by recipients on the information or any part of it). Any liabilities are hereby expressly disclaimed.





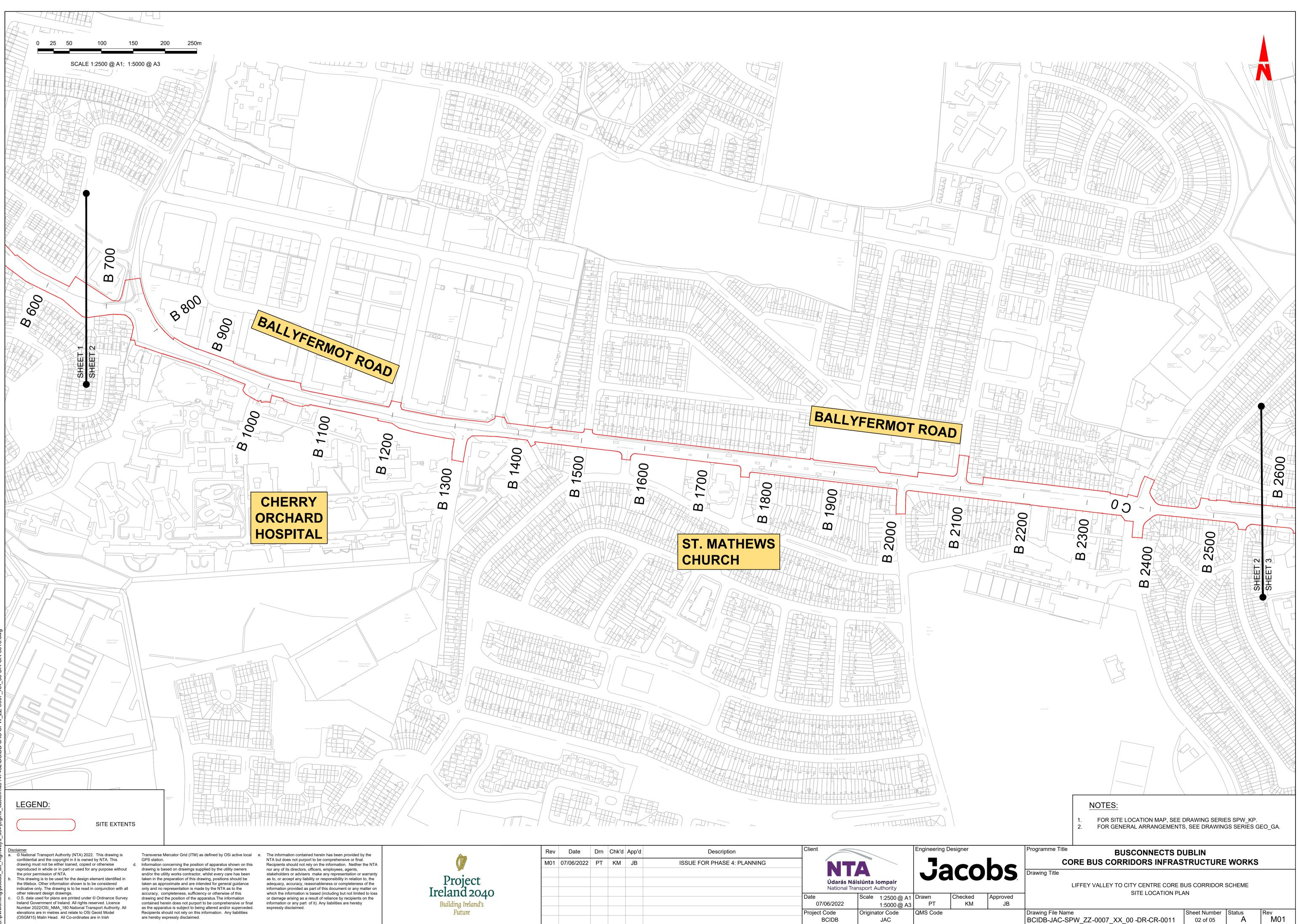




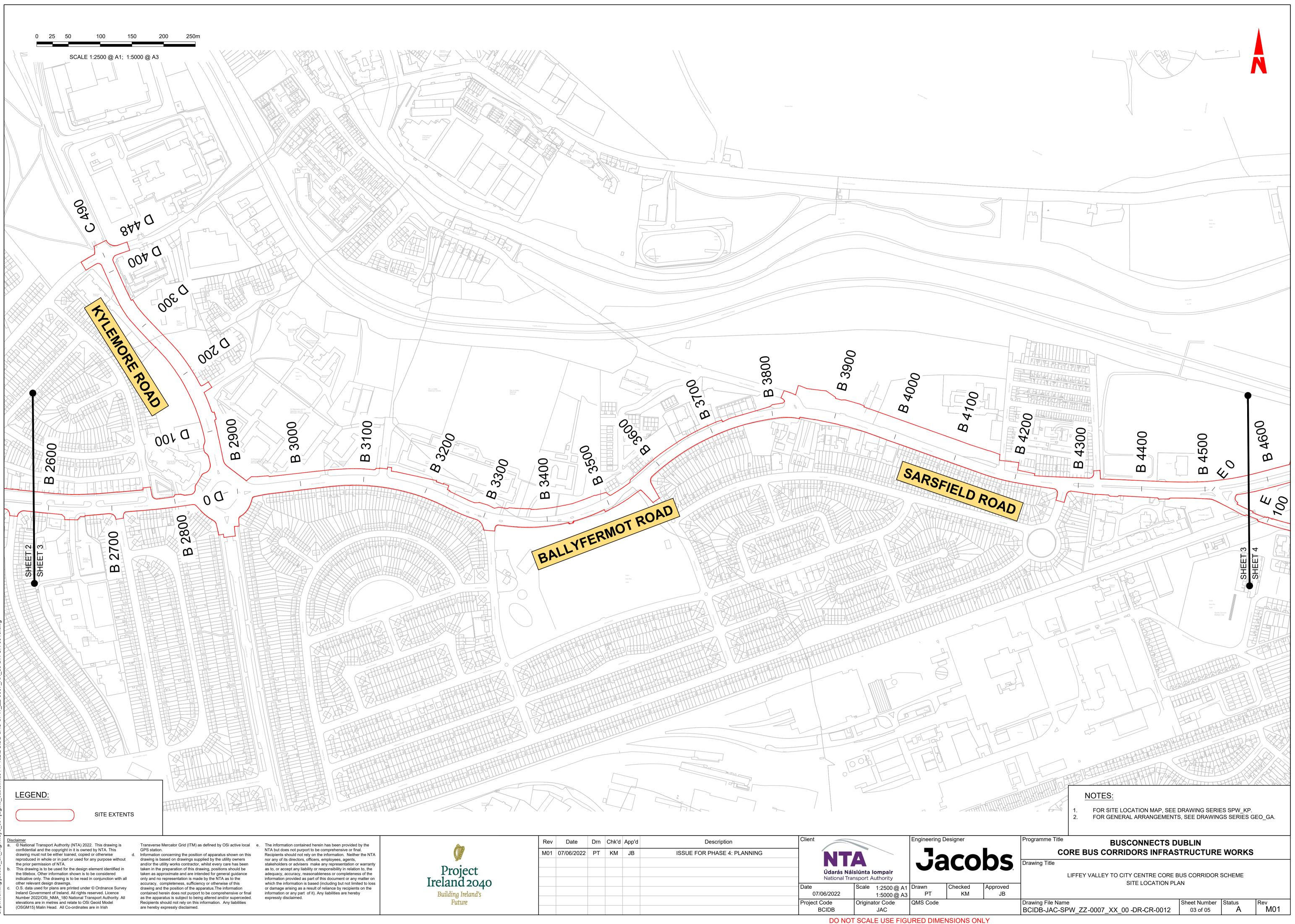




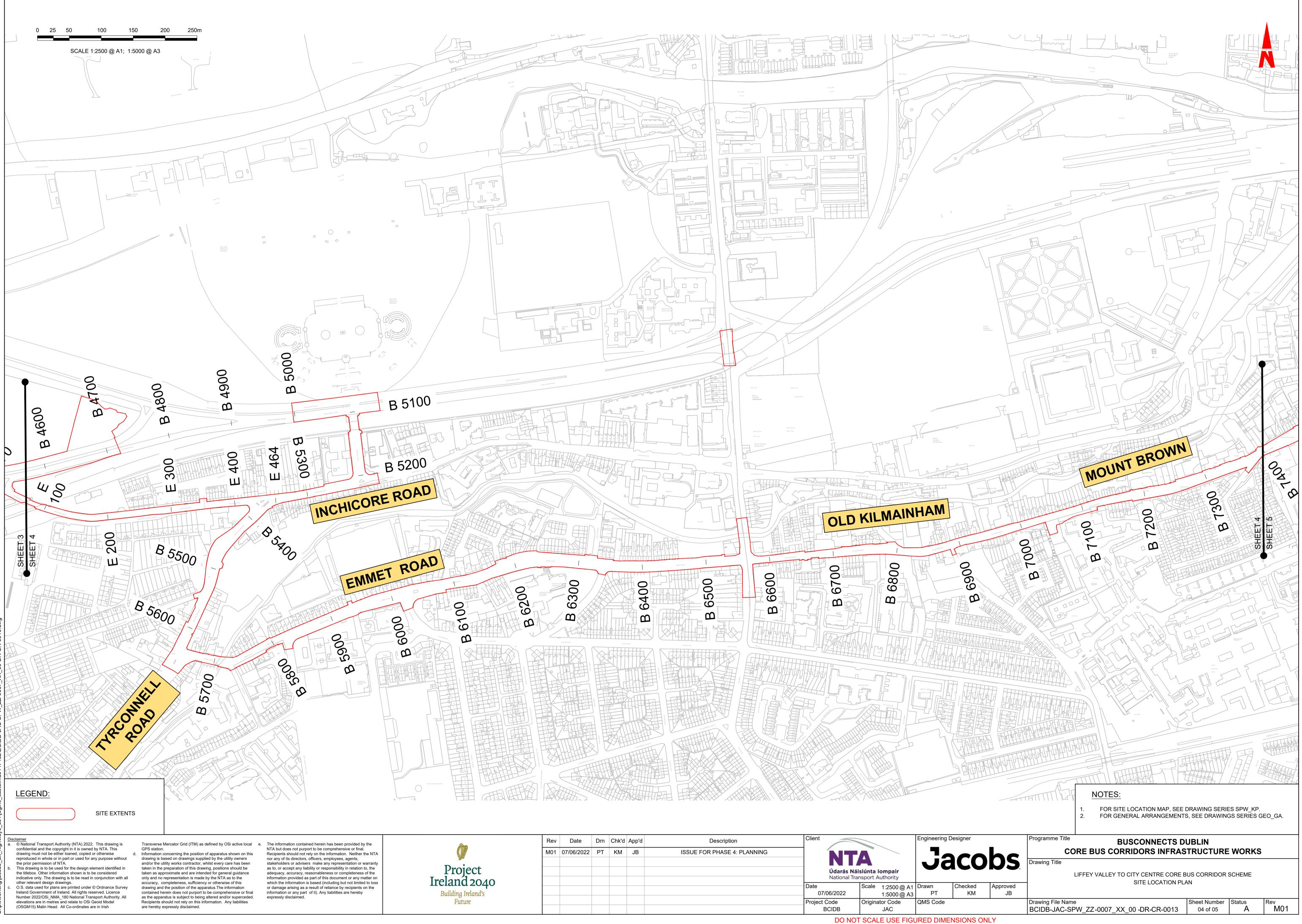
DO NOT SCALE USE FIGURED DIMENSIONS ONLY



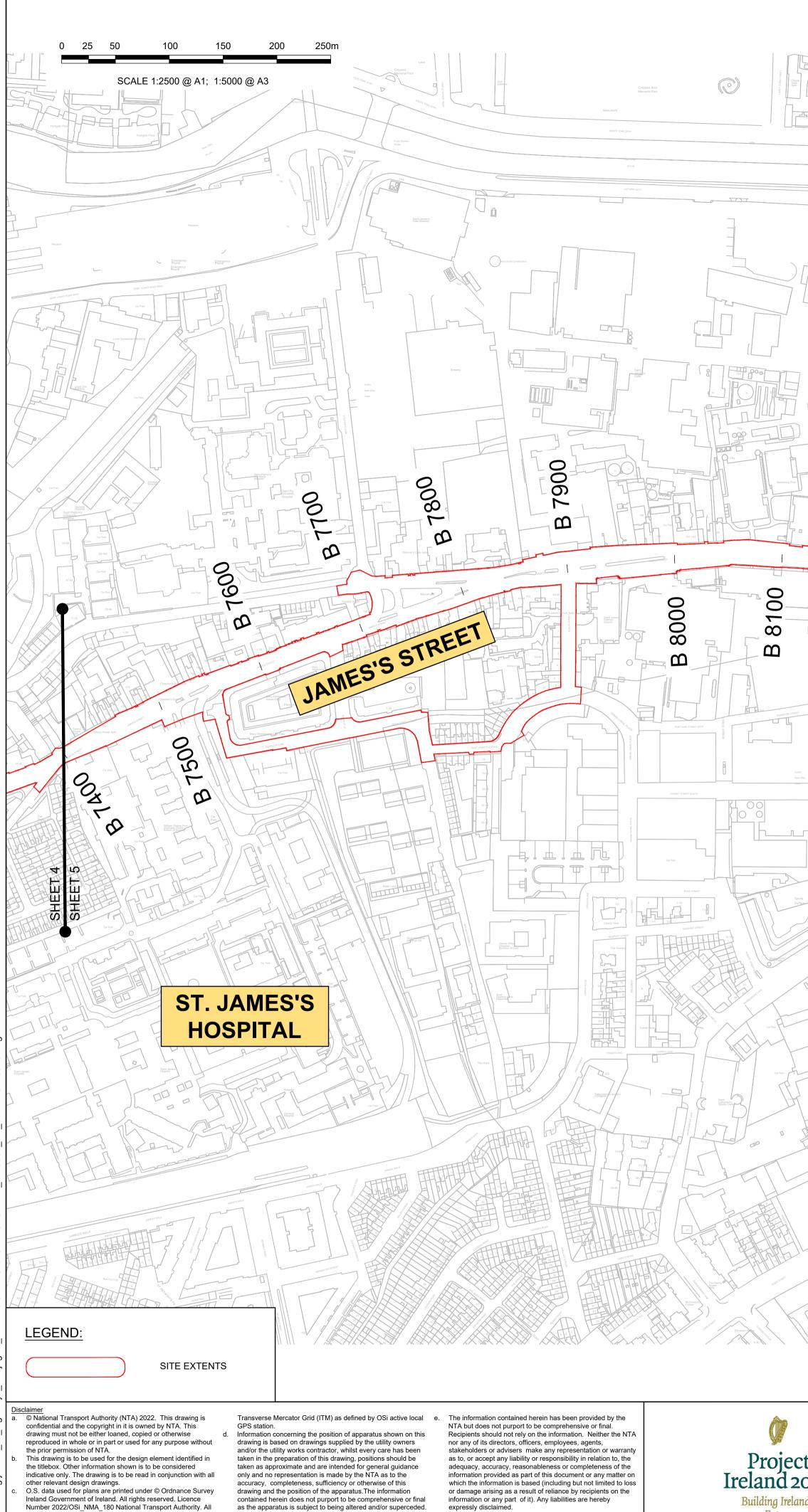
		Date	Dill	Onix u	лрр ч	Description				
	M01	07/06/2022	PT	KM	JB	ISSUE FOR PHASE 4: PLANNING			╴┓	
								A	57	
40								siúnta Iompair nsport Authority		
40 s							Date 07/06/2022	Scale 1:2500 @ A1 1:5000 @ A3		Checked KM
							Project Code BCIDB	Originator Code JAC	QMS Code	•



	Rev	Date	Drn	Chk'd	App'd	Description	Client		Engineering De	esigner
	M01	07/06/2022	PT	KM	JB	ISSUE FOR PHASE 4: PLANNING	Ń	TA	Ja	CO
ct								ás Náisiúnta Iompair nal Transport Authority		
2040 Ind's							Date 07/06/202	2 Scale 1:2500 @ A1 1:5000 @ A3	l	Checked KM
							Project Code BCIDB	Originator Code JAC	QMS Code	



	Rev	Date	Drn	Chk'd	App'd	Description	Client		Engineering D	esigner
	M01	07/06/2022	PT	KM	JB	ISSUE FOR PHASE 4: PLANNING			- ٦	
ר ר							Údarás	Náisiúnta lompair	Jd	
040								Transport Authority		
nd's							Date 07/06/2022	Scale 1:2500@A1 1:5000@A3		Checked KM
							Project Code BCIDB	Originator Code JAC	QMS Code	
	•									



(OSGM15) Malin Head. All Co-ordinates are in Irish

Number 2022/OSi_NMA_180 National Transport Authority. All elevations are in metres and relate to OSi Geoid Model

as the apparatus is subject to being altered and/or superceded. Recipients should not rely on this information. Any liabilities are hereby expressly disclaimed.



N A 14 14 14 14 CORNMARKET HIGH STREET THOMAS STREET THOMAS STREET WEST THOMAS STREET W 8200 B 8900 8300 B 8800 8400 8700 B 9000 B 9017 8500 В 8600 Ш Ð Ω Ŋ m NOTES: FOR SITE LOCATION MAP, SEE DRAWING SERIES SPW_KP. FOR GENERAL ARRANGEMENTS, SEE DRAWINGS SERIES GEO_GA. Programme Title **BUSCONNECTS DUBLIN** CORE BUS CORRIDORS INFRASTRUCTURE WORKS **bbs**. Drawing Title LIFFEY VALLEY TO CITY CENTRE CORE BUS CORRIDOR SCHEME SITE LOCATION PLAN Approved JB Drawing File Name Sheet Number Status Rev BCIDB-JAC-SPW_ZZ-0007_XX_00 -DR-CR-0014 M01 05 of 05 Α

	Rev	Date	Drn	Chk'd	App'd	Description	Client		Engineering [)esigner	
	M01	07/06/2022	PT	KM	JB	ISSUE FOR PHASE 4: PLANNING	NT	A	Ja	NCO	h
ct 2040								isiúnta Iompair nsport Authority			
ind's							Date 07/06/2022	Scale 1:2500 @ A1 1:5000 @ A3		Checked KM	Appr
							Project Code BCIDB	Originator Code JAC	QMS Code		
							DO NO	T SCALE USE FIG	JRED DIME	NSIONS ON	LY



BUSCONNECTS DUBLIN CORE BUS CORRIDORS INFRASTRUCTURE WORKS

DRAWING SERIES NUMBER(S)

BCIDB-JAC-GEO_IX-0007_XX_00-DR-CR-0001 BCIDB-JAC-GEO KP-0007 XX 00-DR-CR-0001 BCIDB-JAC-GEO_GA-0007_XX_00-DR-CR-0003 to 0028

© National Transport Authority (NTA) 2022. This drawing is confidential and the copyright in it is owned by NTA. This drawing must not be either loaned, copied or otherwise reproduced in whole or in part or used for any purpose without the prior permission of NTA. This drawing is to be used for the design element identified in the titlebox. Other information shown is to be considered indicative only. The drawing is to be read in conjunction with all

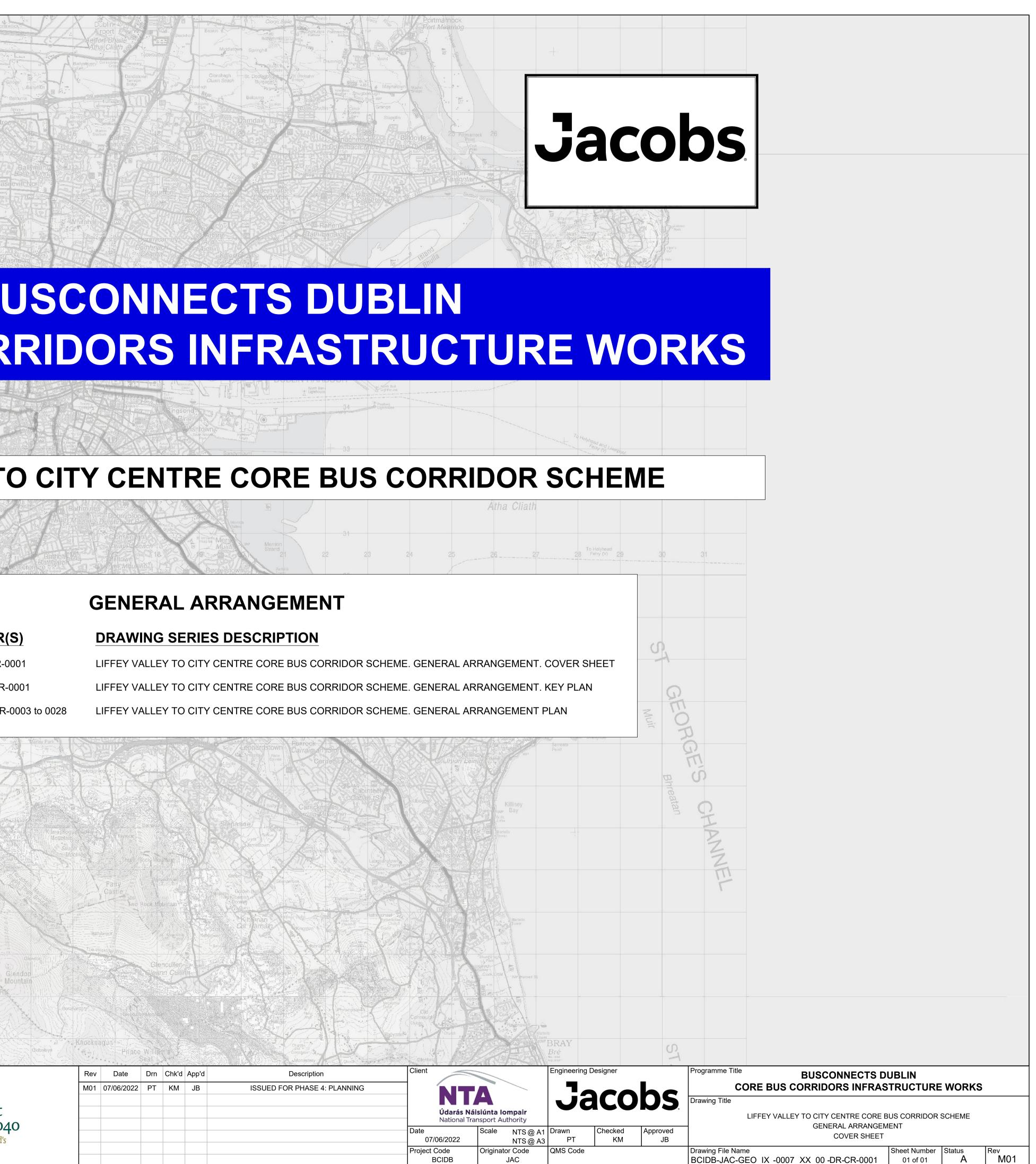
other relevant design drawings. O.S. data used for plans are printed under © Ordnance Survey Ireland Government of Ireland. All rights reserved. Licence Number 2022/OSi_NMA_180 National Transport Authority. All elevations are in metres and relate to OSi Geoid Model (OSGM15) Malin Head. All Co-ordinates are in Irish

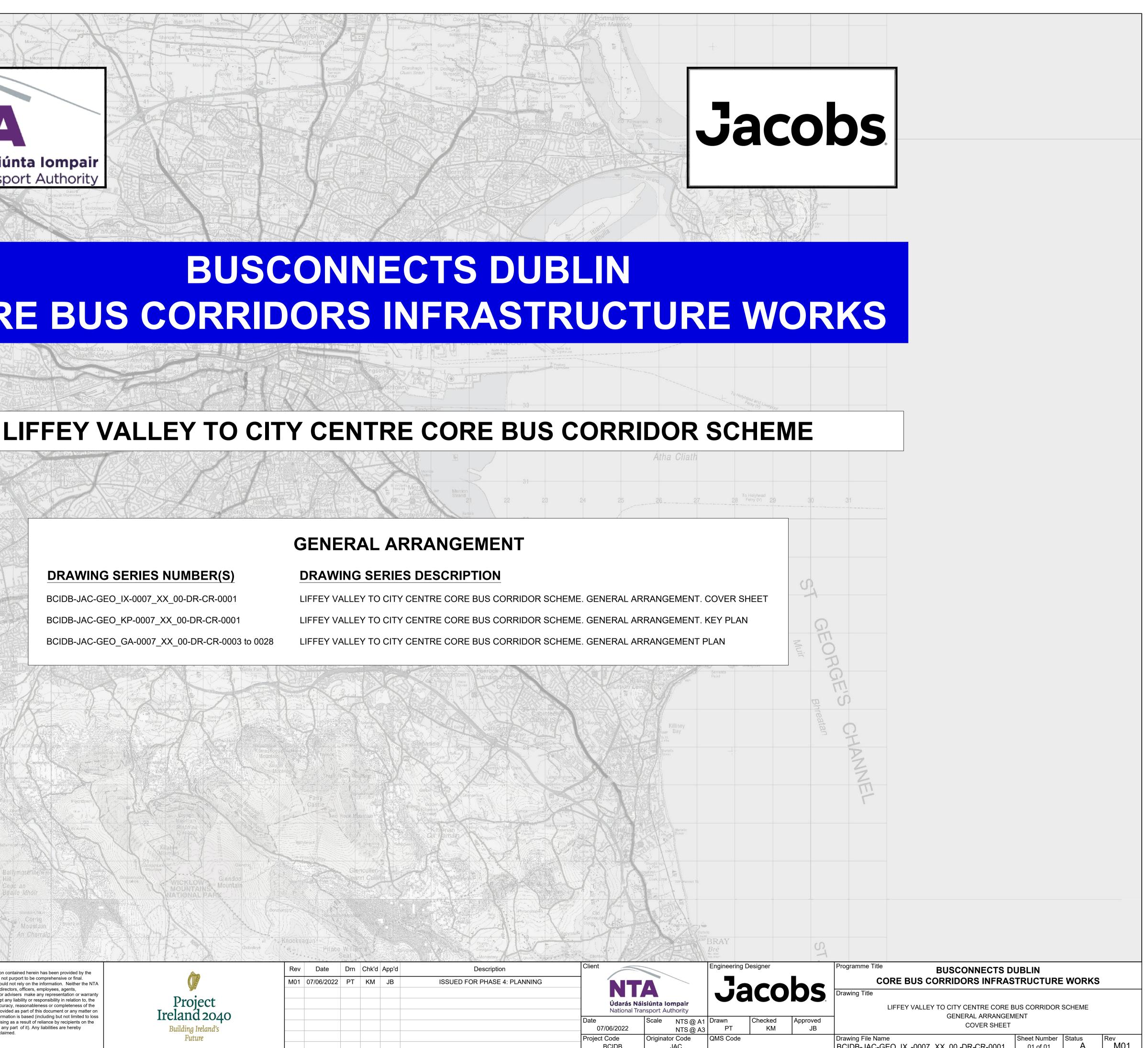
GPS station. d. Information concerning the position of apparatus shown on this drawing is based on drawings supplied by the utility owners and/or the utility works contractor, whilst every care has been taken in the preparation of this drawing, positions should be taken as approximate and are intended for general guidance only and no representation is made by the NTA as to the accuracy, completeness, sufficiency or otherwise of this drawing and the position of the apparatus. The information contained herein does not purport to be comprehensive or final as the apparatus is subject to being altered and/or superceded. Recipients should not rely on this information. Any liabilities are hereby expressly disclaimed.

Transverse Mercator Grid (ITM) as defined by OSi active local e.

The information contained herein has been provided by the NTA but does not purport to be comprehensive or final. Recipients should not rely on the information. Neither the NTA nor any of its directors, officers, employees, agents, stakeholders or advisers make any representation or warranty as to, or accept any liability or responsibility in relation to, the adequacy, accuracy, reasonableness or completeness of the information provided as part of this document or any matter on which the information is based (including but not limited to loss or damage arising as a result of reliance by recipients on the information or any part of it). Any liabilities are hereby expressly disclaimed.

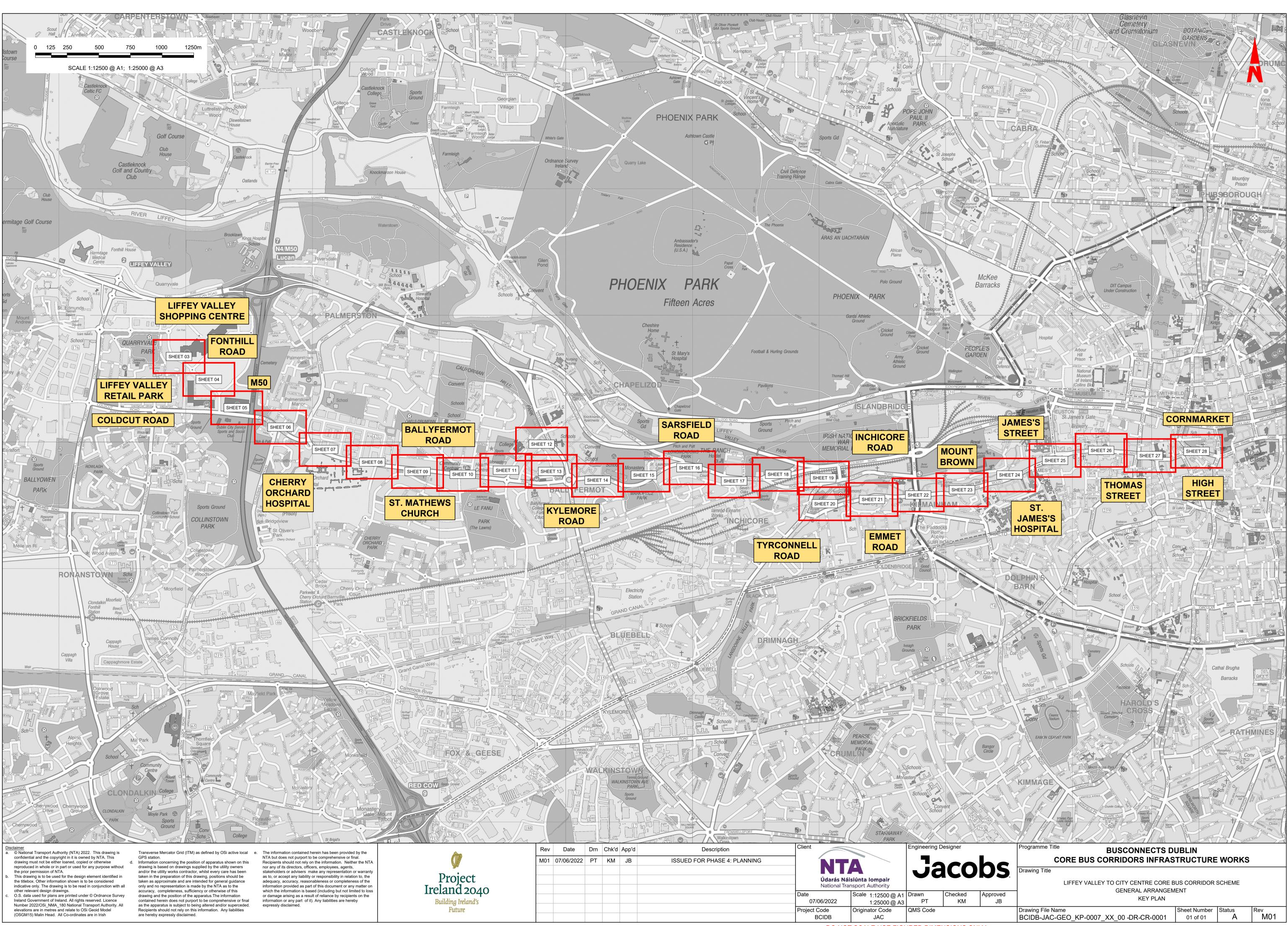


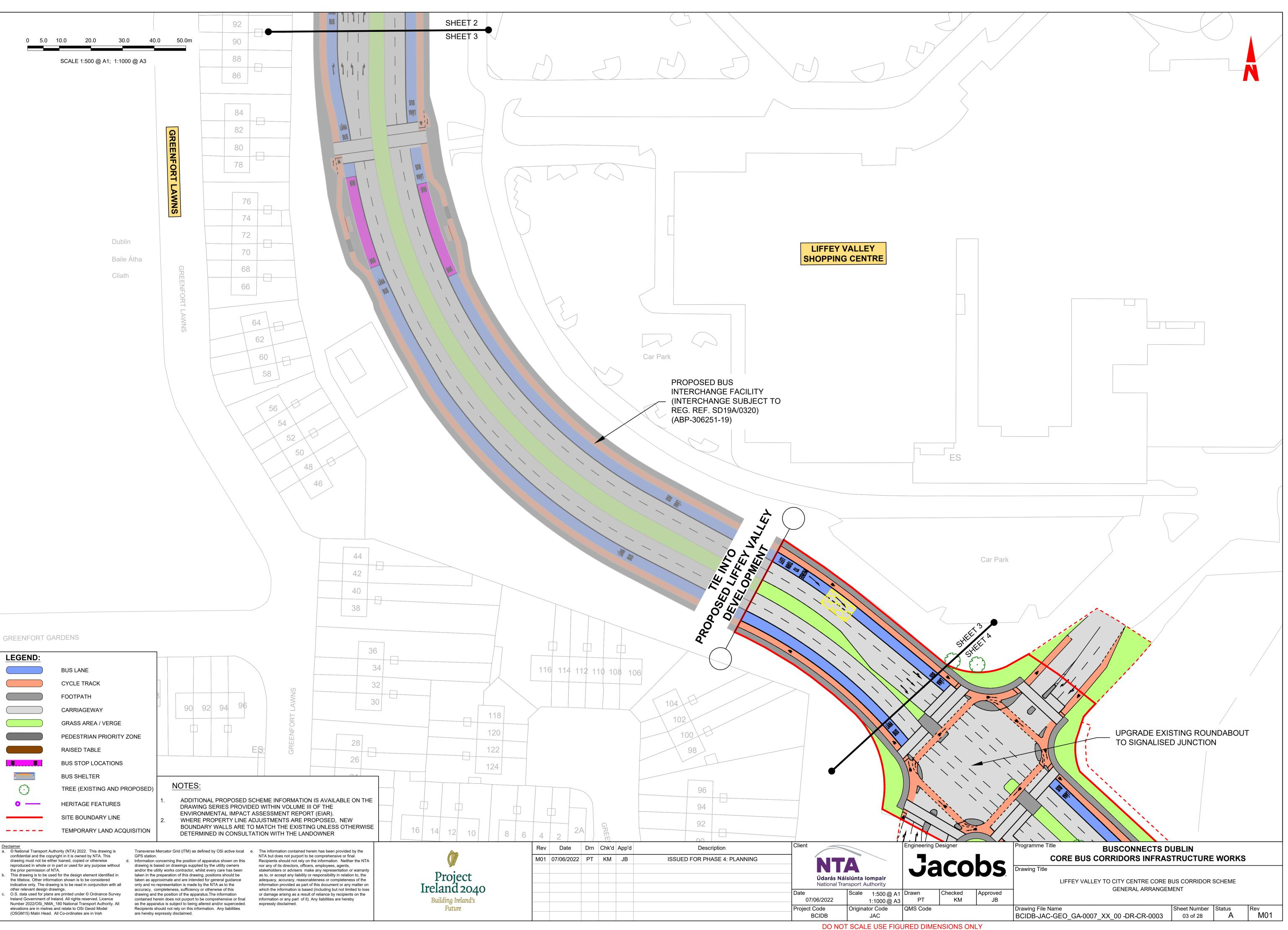


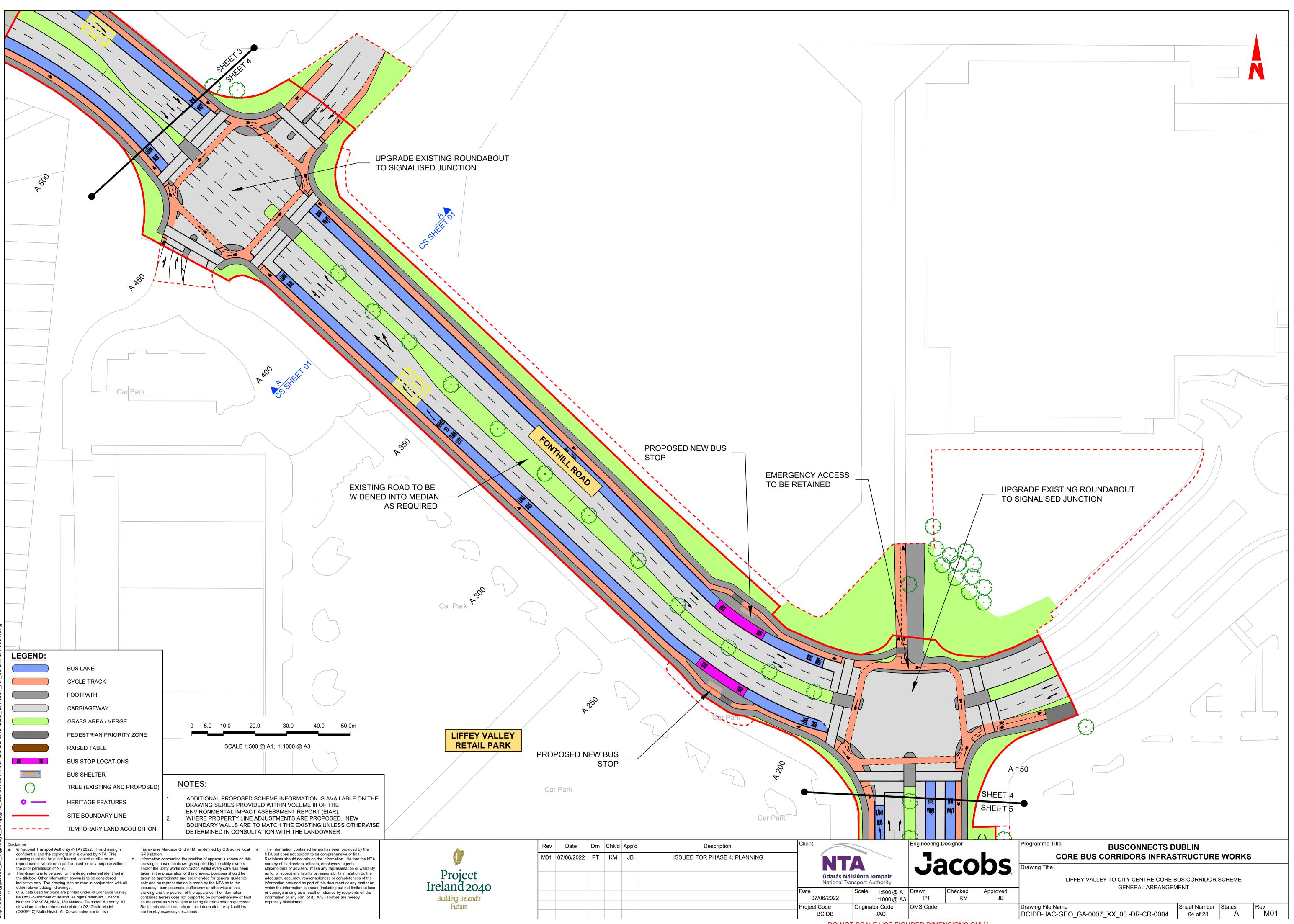


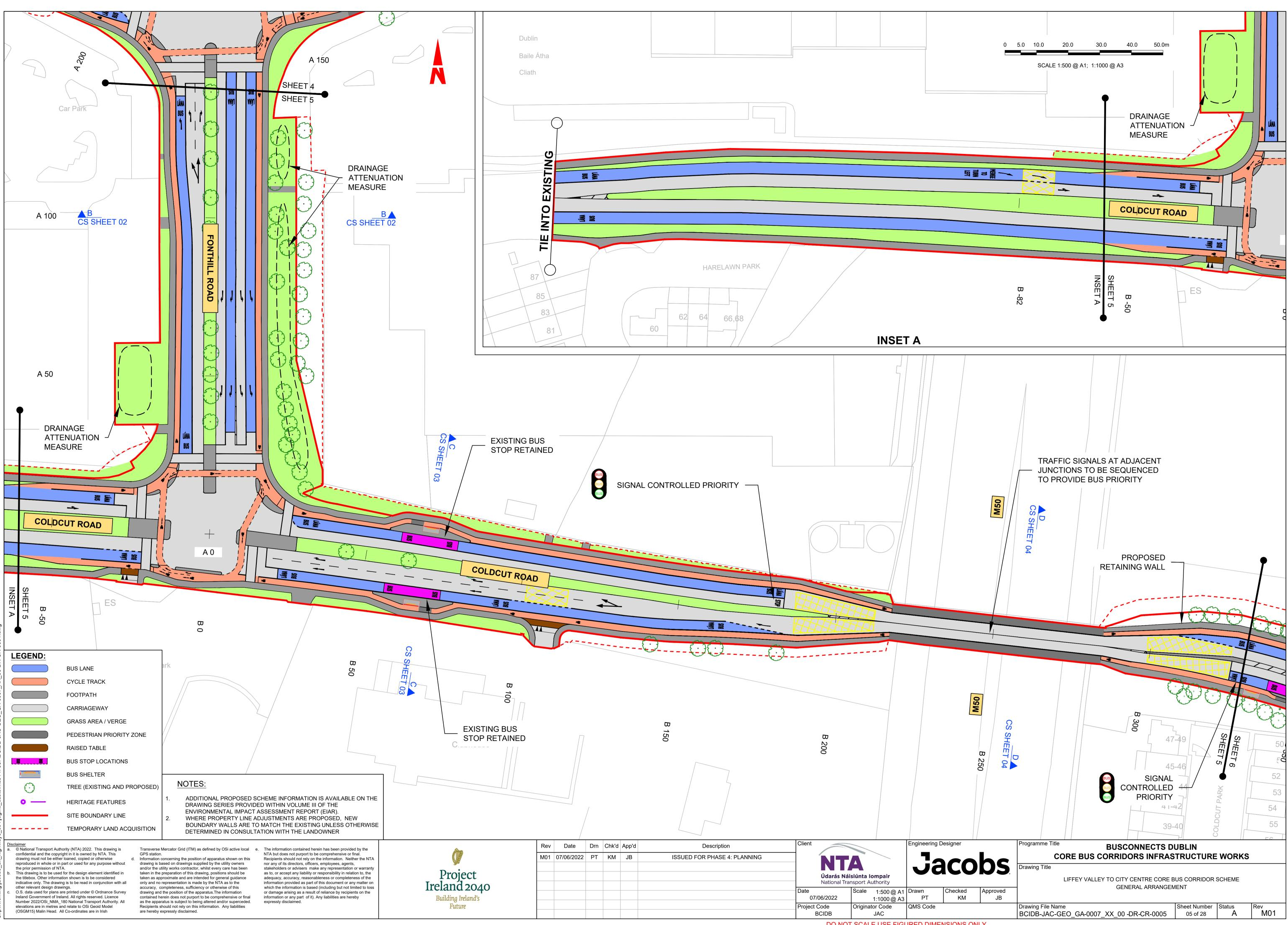
2	PT	КМ	JB	ISSUED FOR PHASE 4: PLANNING		siúnta lompair nsport Authority	Ja	ICO
					Date 07/06/2022	Scale NTS @ A1 NTS @ A3	Drawn PT	Checked KM
					Project Code BCIDB	Originator Code JAC	QMS Code	

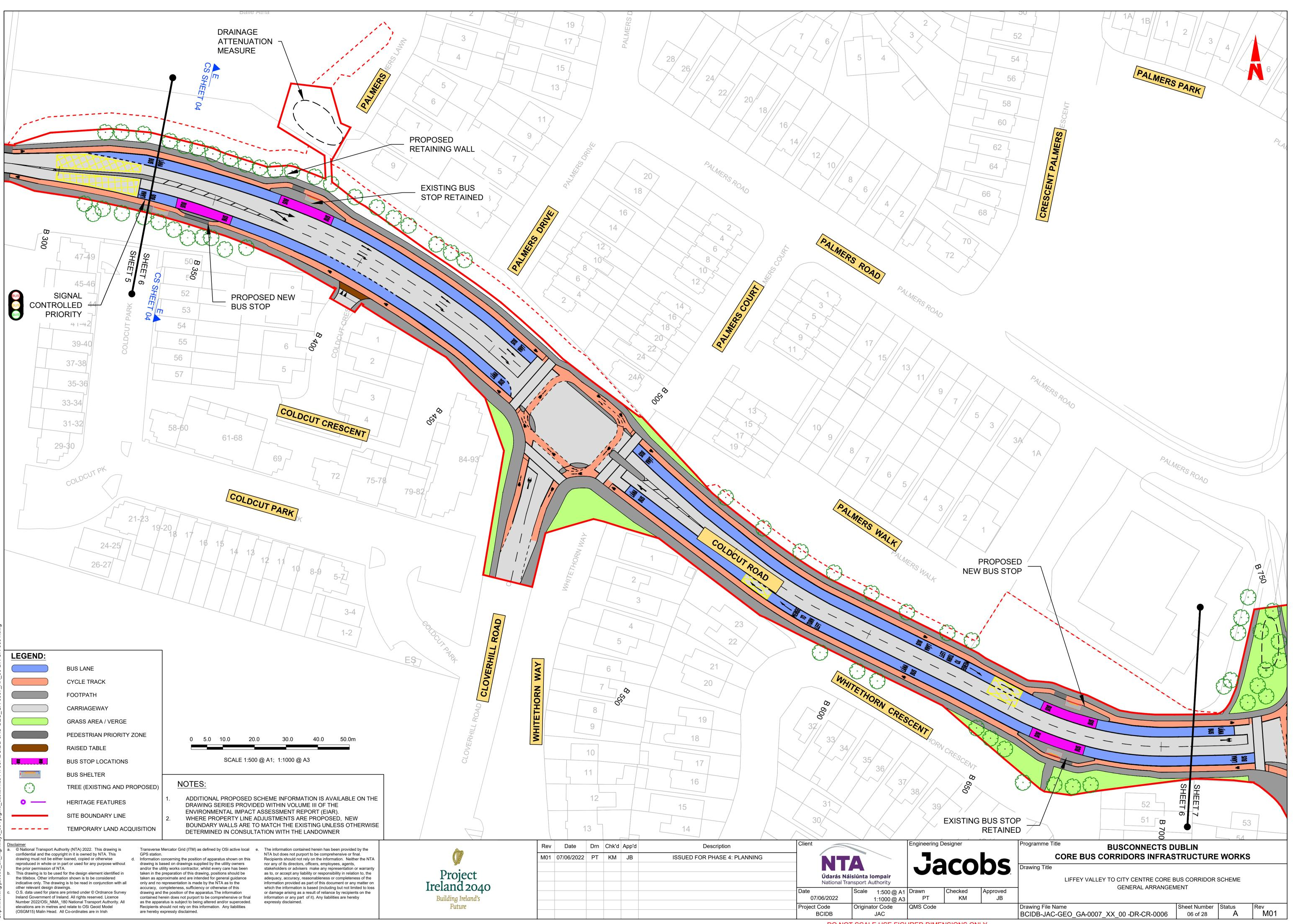
DO NOT SCALE USE FIGURED DIMENSIONS ONLY

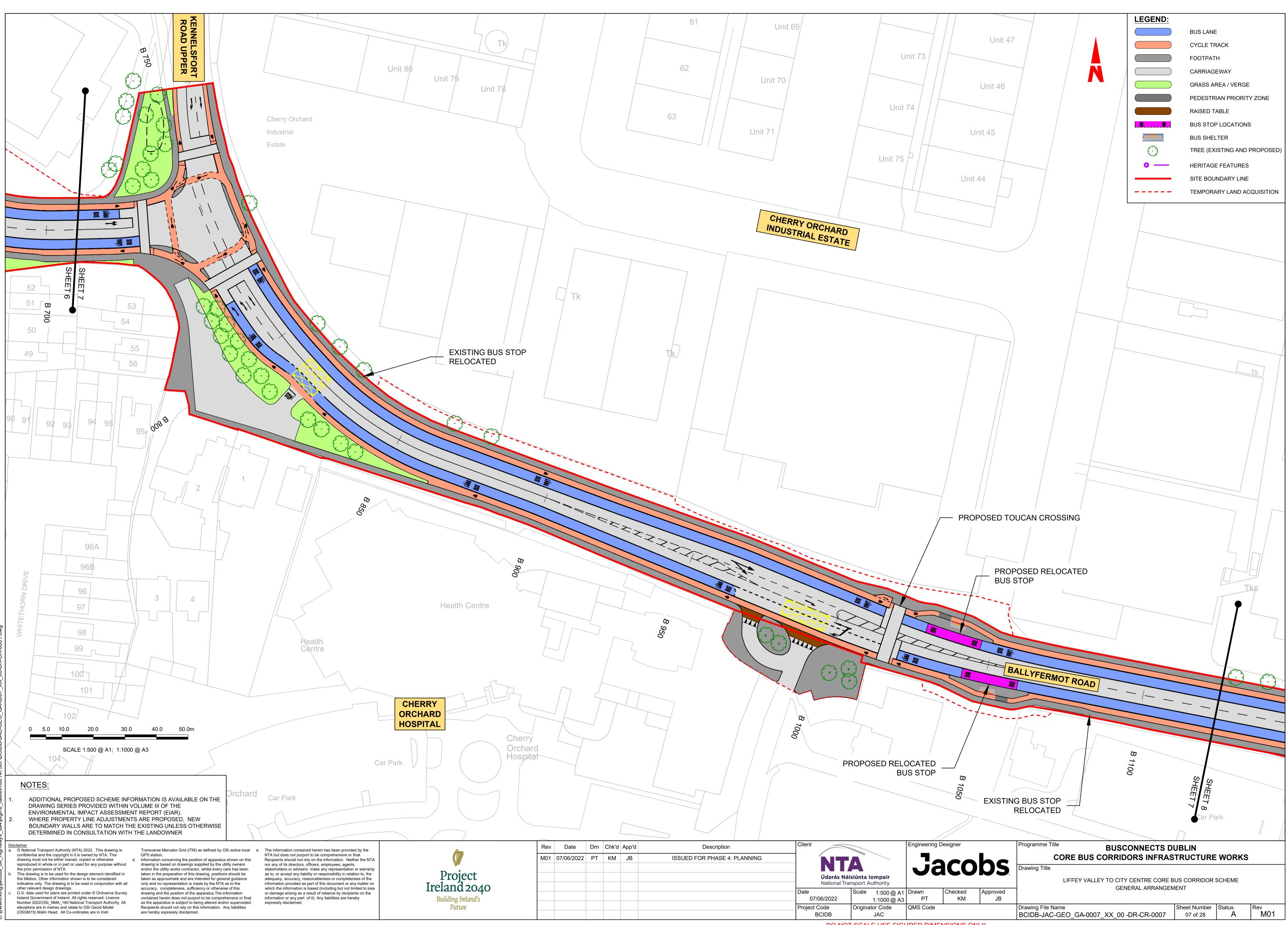


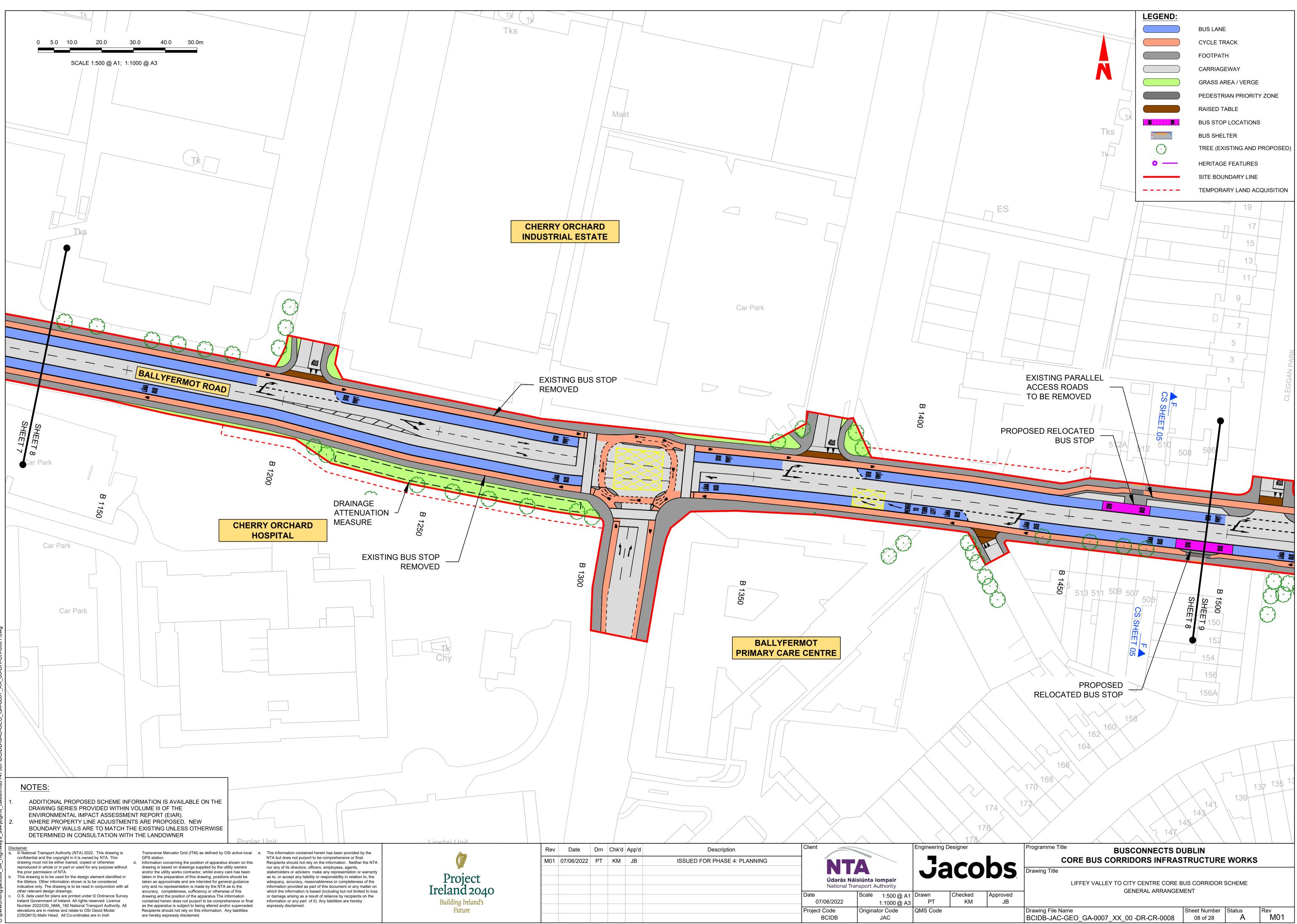


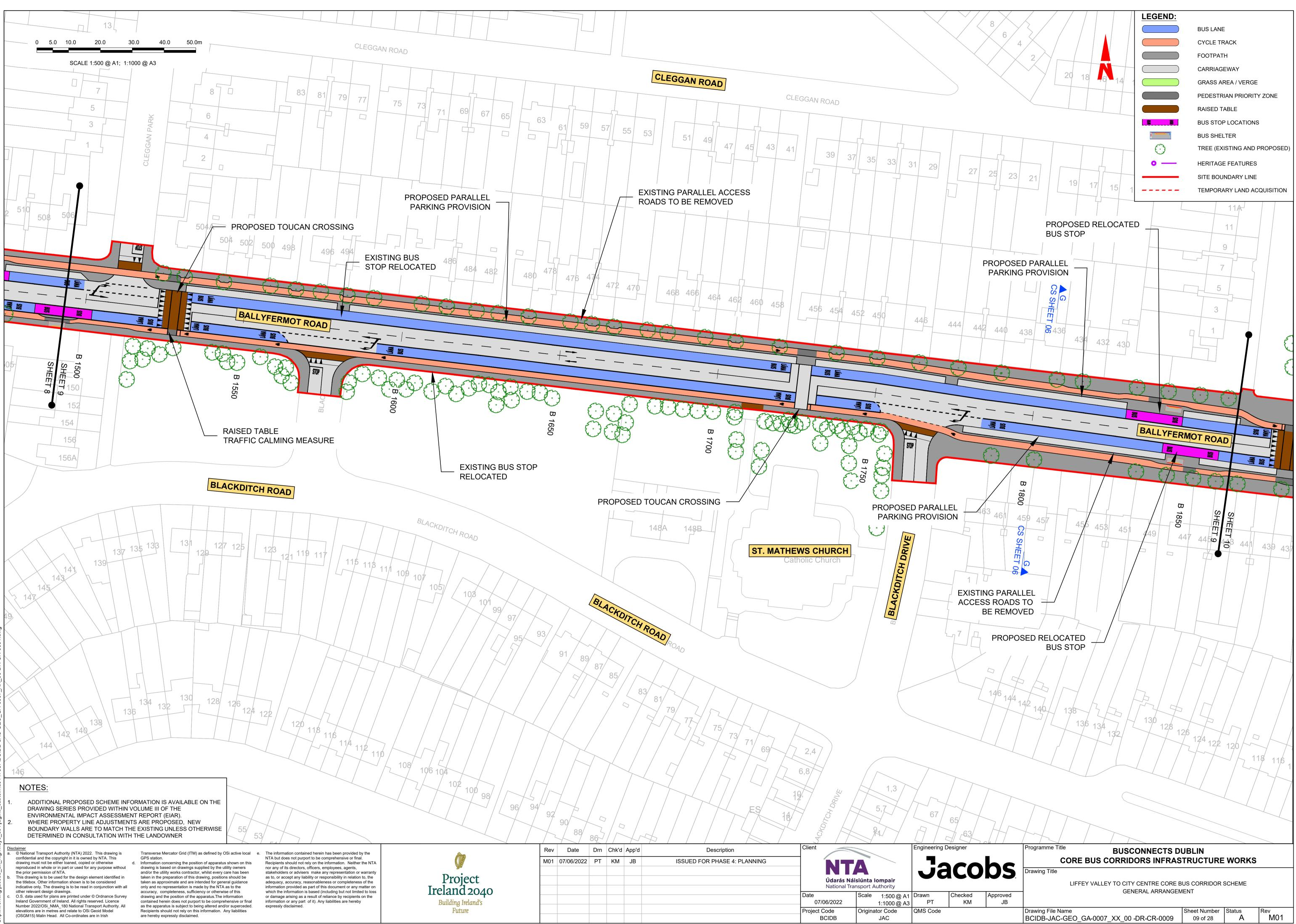




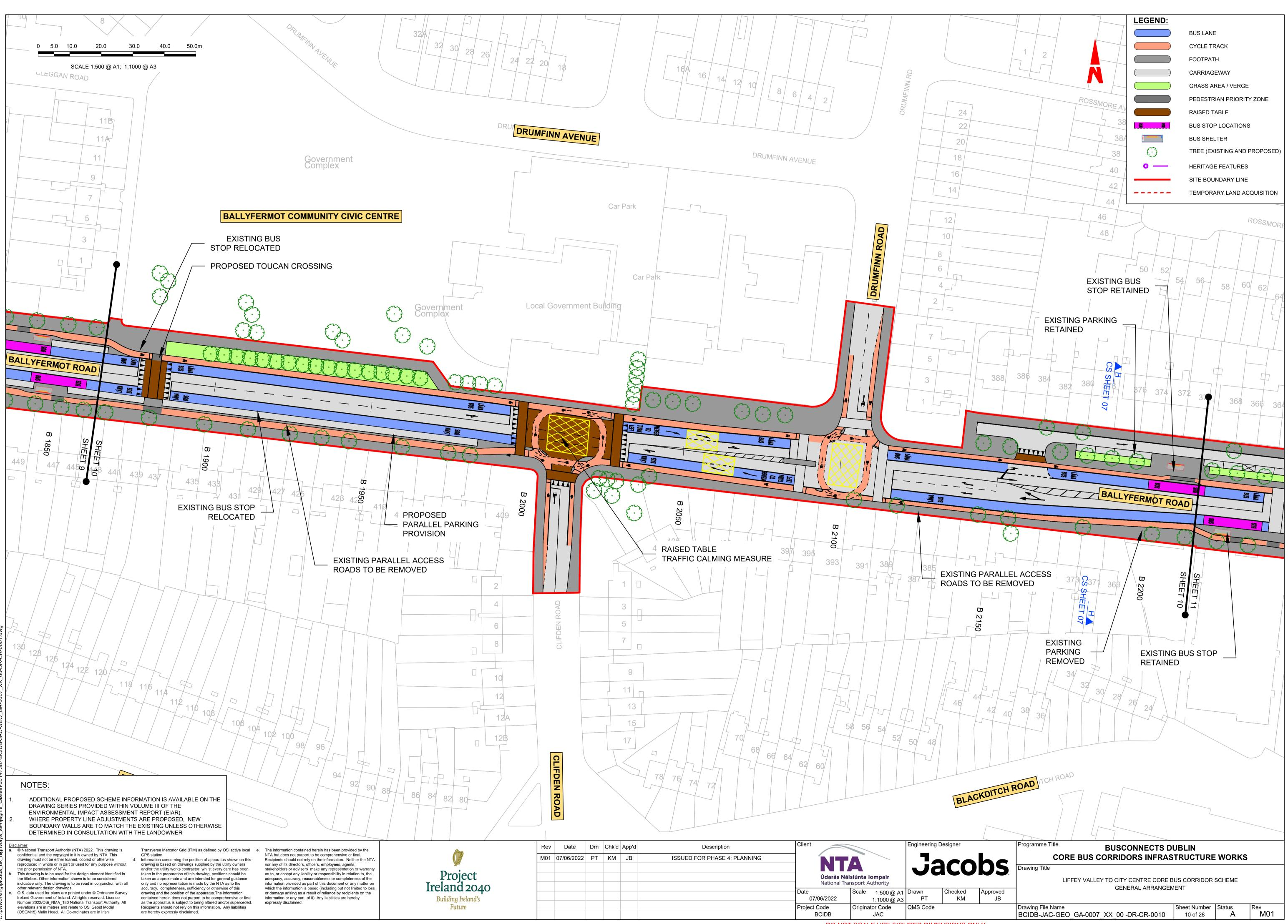




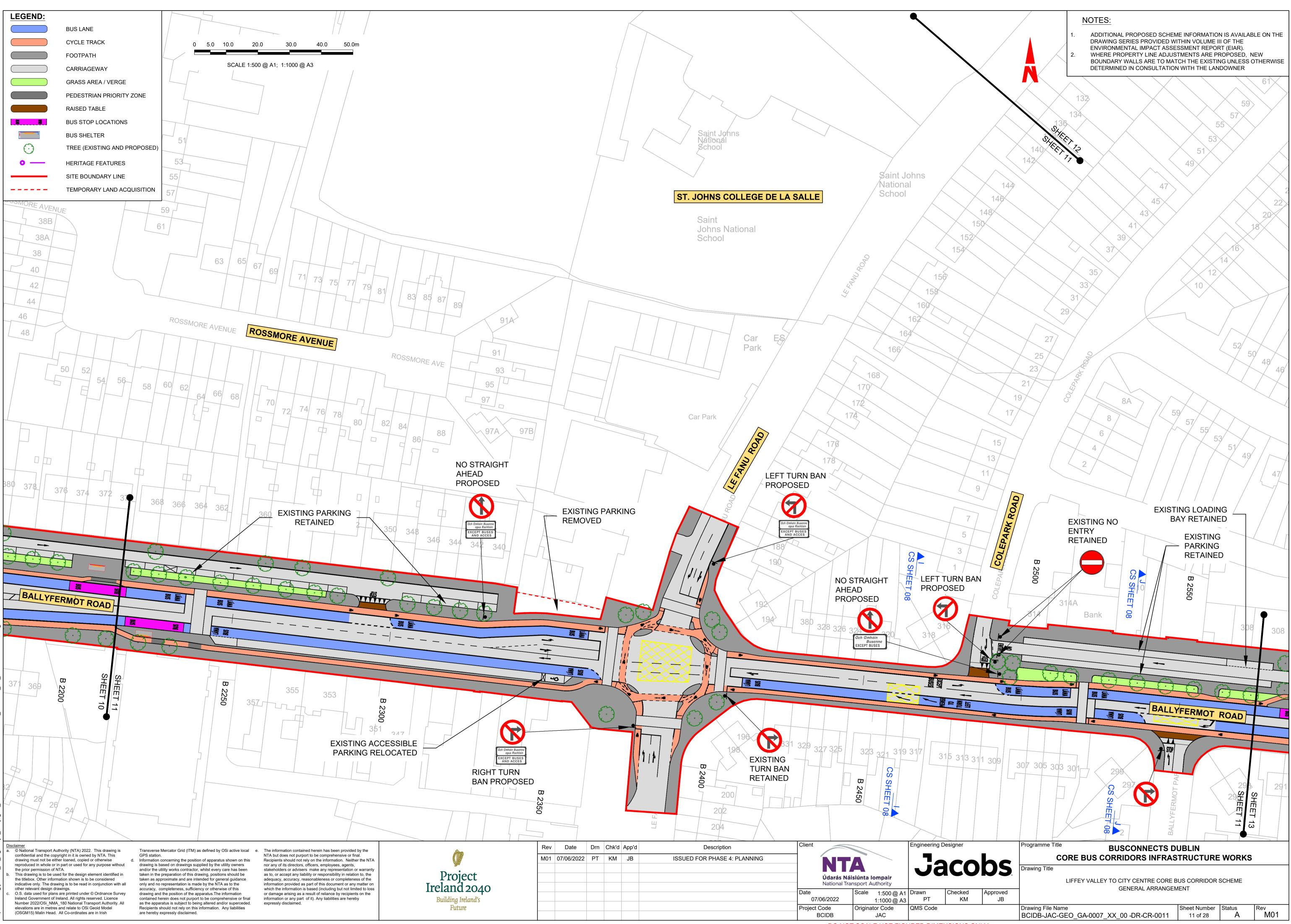


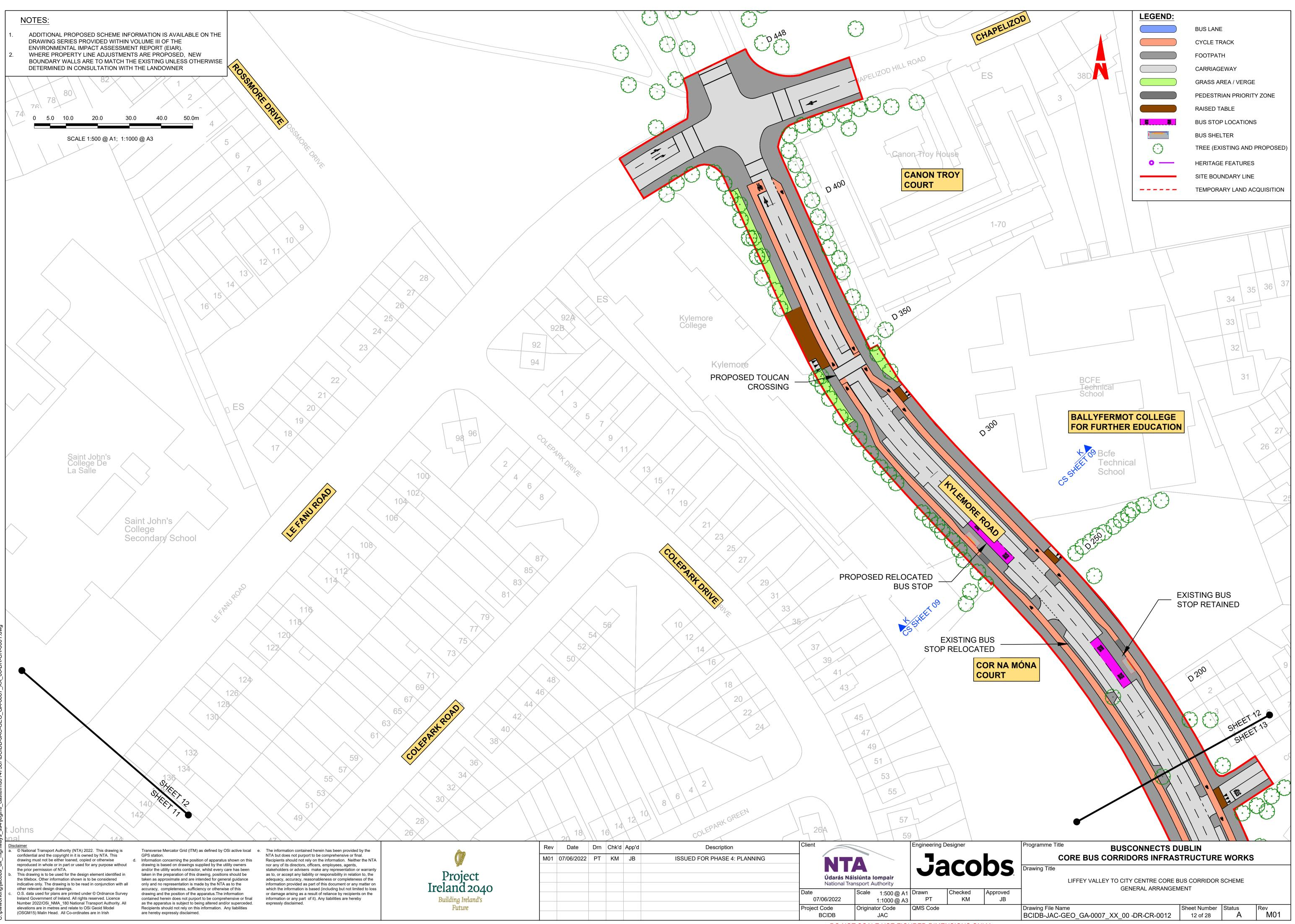


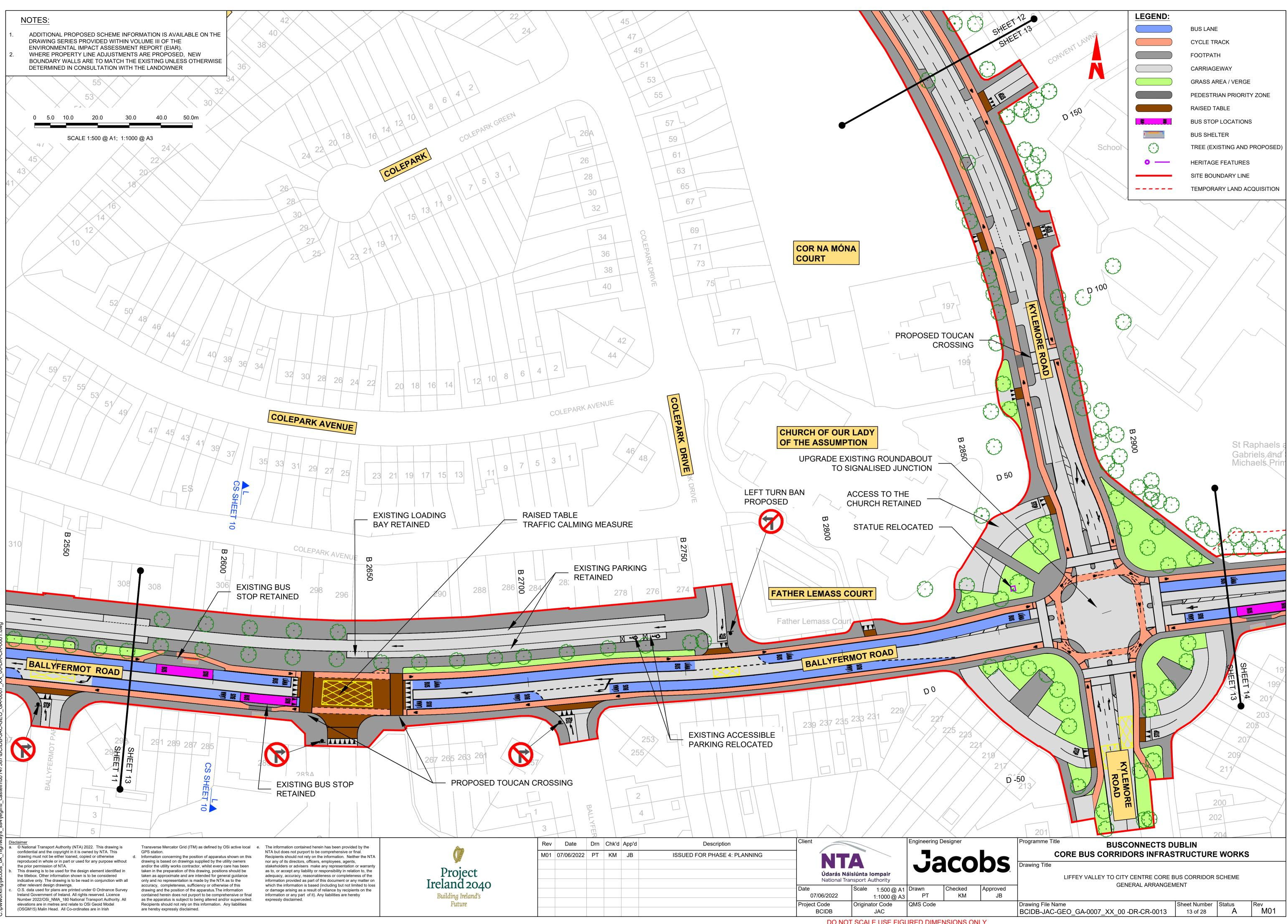
Rev	Date	Drn	Chk'd	App'd	Description	Client				Engineering D	esigner
M01	07/06/2022	PT	KM	JB	ISSUED FOR PHASE 4: PLANNING		NT	A		Ja	
							Údarás Nái National Trar				
						Date 07/0	06/2022	Scale	1:500 @ A1 1:1000 @ A3	Drawn PT	Checked KM
						Project C B	ode CIDB	Originat	tor Code JAC	QMS Code	

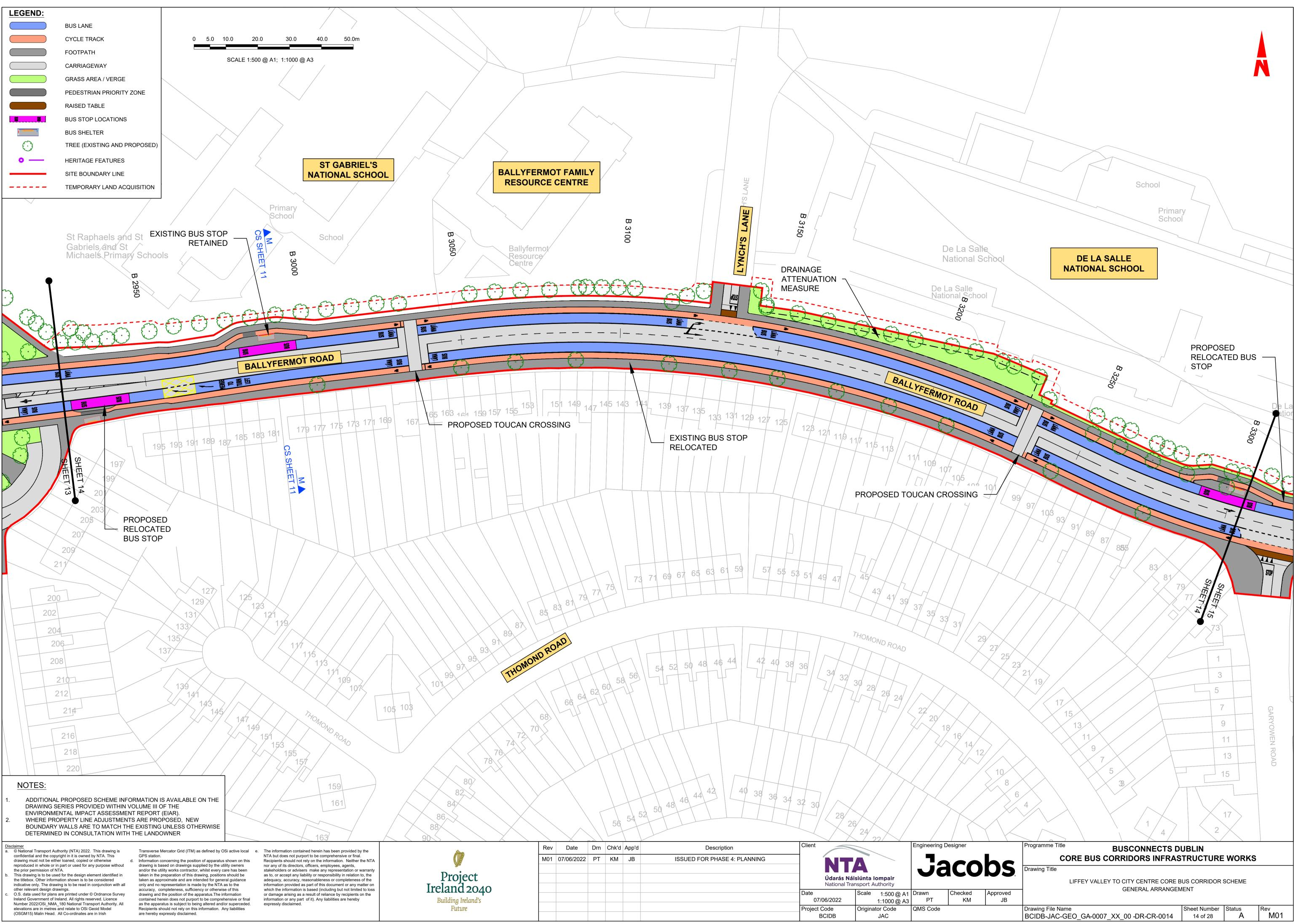


	Rev	Date	Drn	Chk'd	App'd	Description	Client				Engineering D	esigner
	M01	07/06/2022	PT	KM	JB	ISSUED FOR PHASE 4: PLANNING	_	NT	A		Ja	CO
								Údarás Nái National Trai				
J							Date 07/	06/2022	Scale	1:500 @ A1 1:1000 @ A3		Checked KM
							Project (E	Code 3CIDB	Originat	or Code JAC	QMS Code	

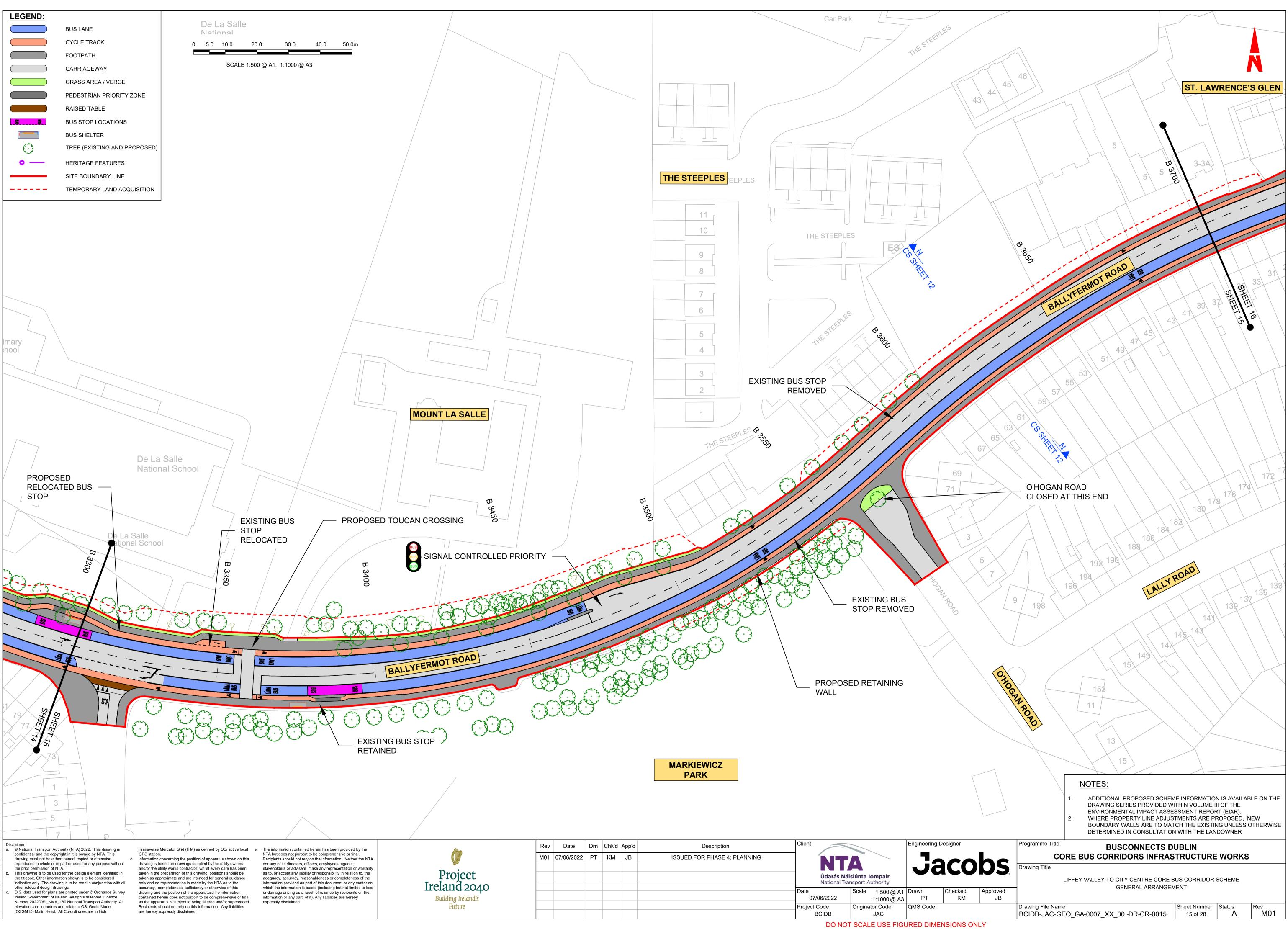




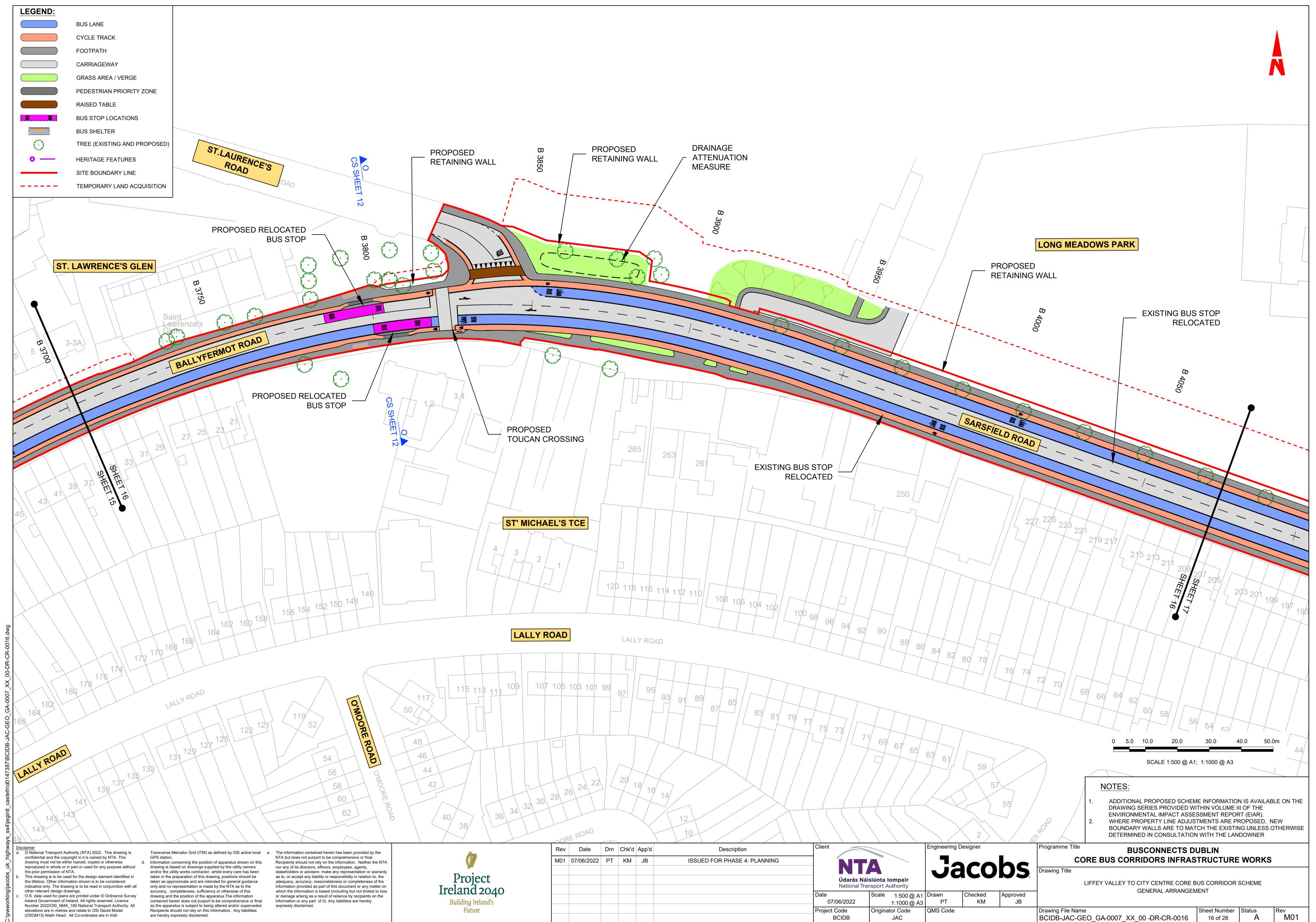




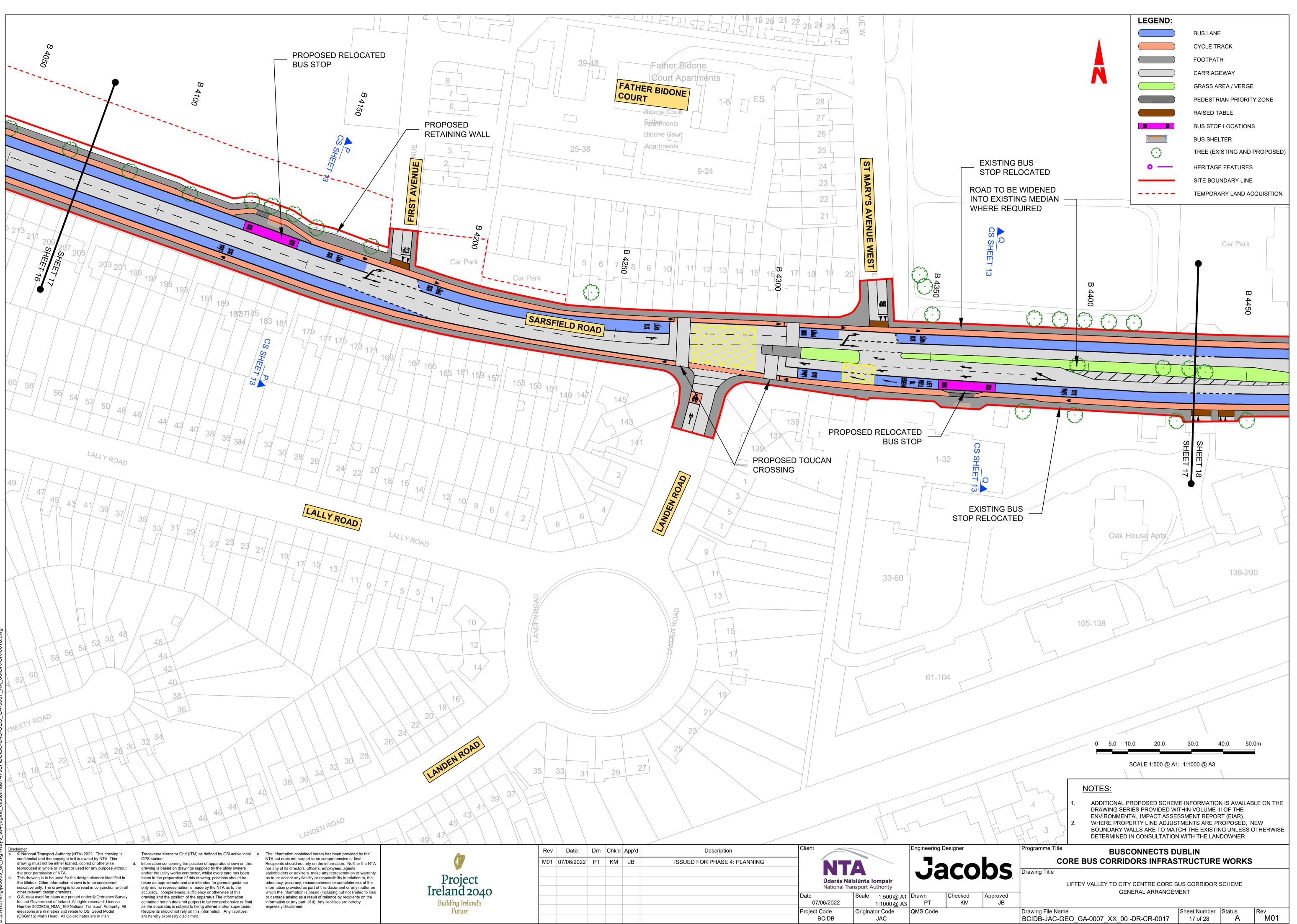
	Rev	Date	Drn	Chk'd	App'd	Description	Client			Engineering D	esigner
	M01	07/06/2022	PT	KM	JB	ISSUED FOR PHASE 4: PLANNING		NT	A	Ja	
10							-		siúnta Iompair nsport Authority		
+0							Date 07/	06/2022	Scale 1:500 @ A1 1:1000 @ A3		Checked KM
							Project (E	Code 3CIDB	Originator Code JAC	QMS Code	



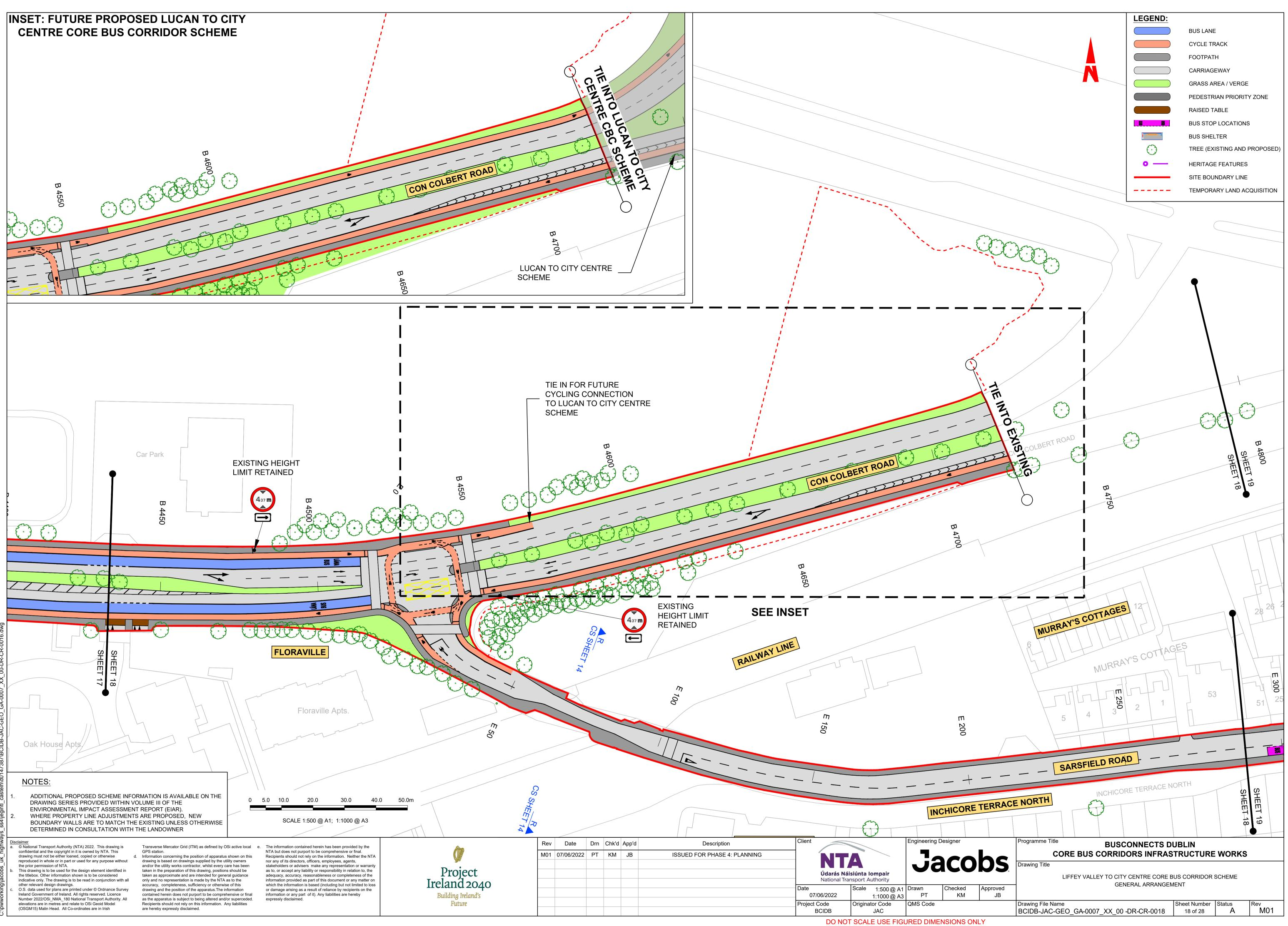
	Rev	Date	Drn	Chk'd	App'd	Description	Client		Engineering	Designer
	M01	07/06/2022	PT	KM	JB	ISSUED FOR PHASE 4: PLANNING		ТЛ		
ct								ás Náisiúnta Iompair nal Transport Authority	J	
.040 nd's							Date 07/06/202	Scale 1:500 @ 2 1:1000 @	9 A1 Drawn 9 A3 PT	Checked KM
							Project Code BCIDB	Originator Code JAC	QMS Code	•

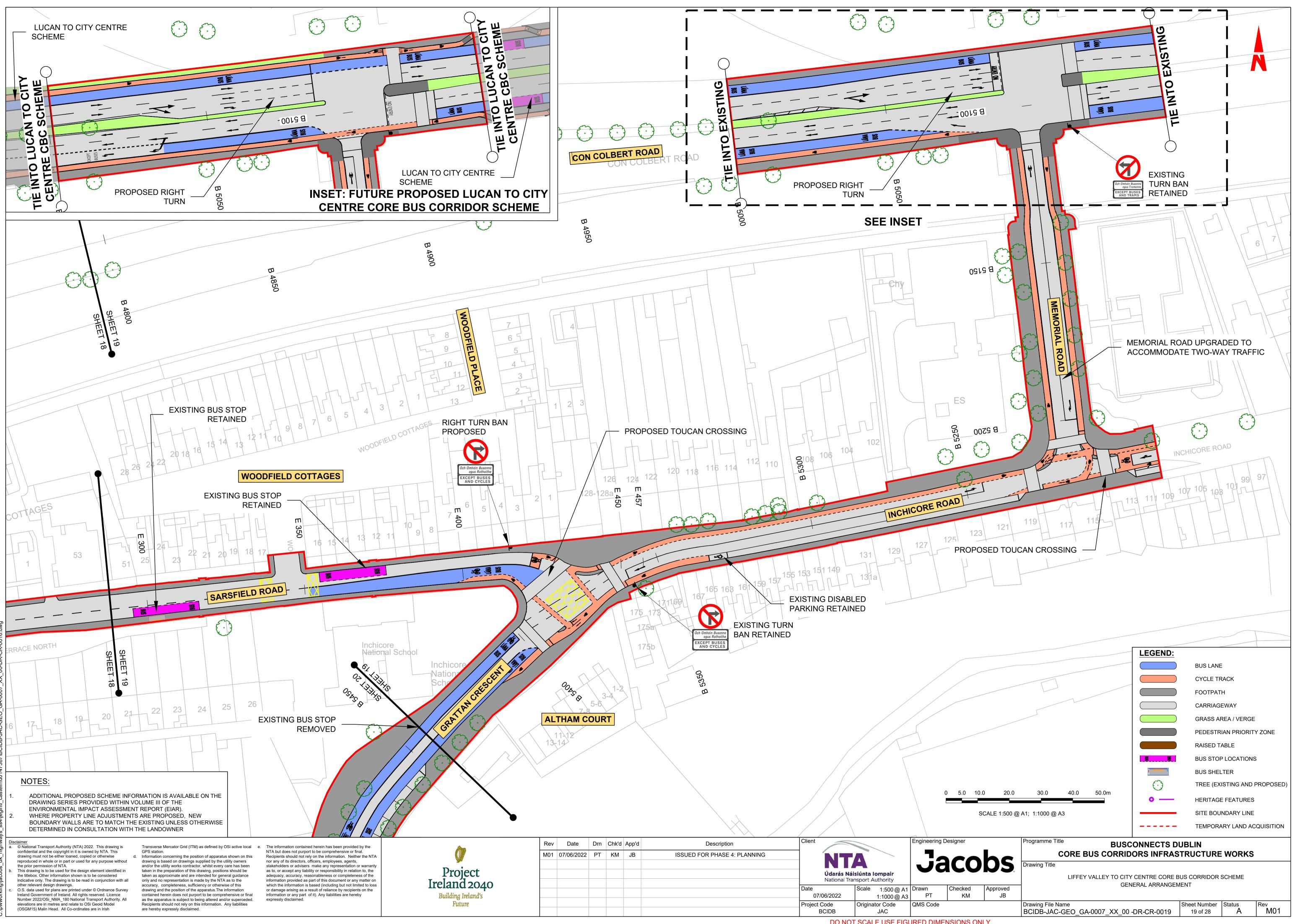


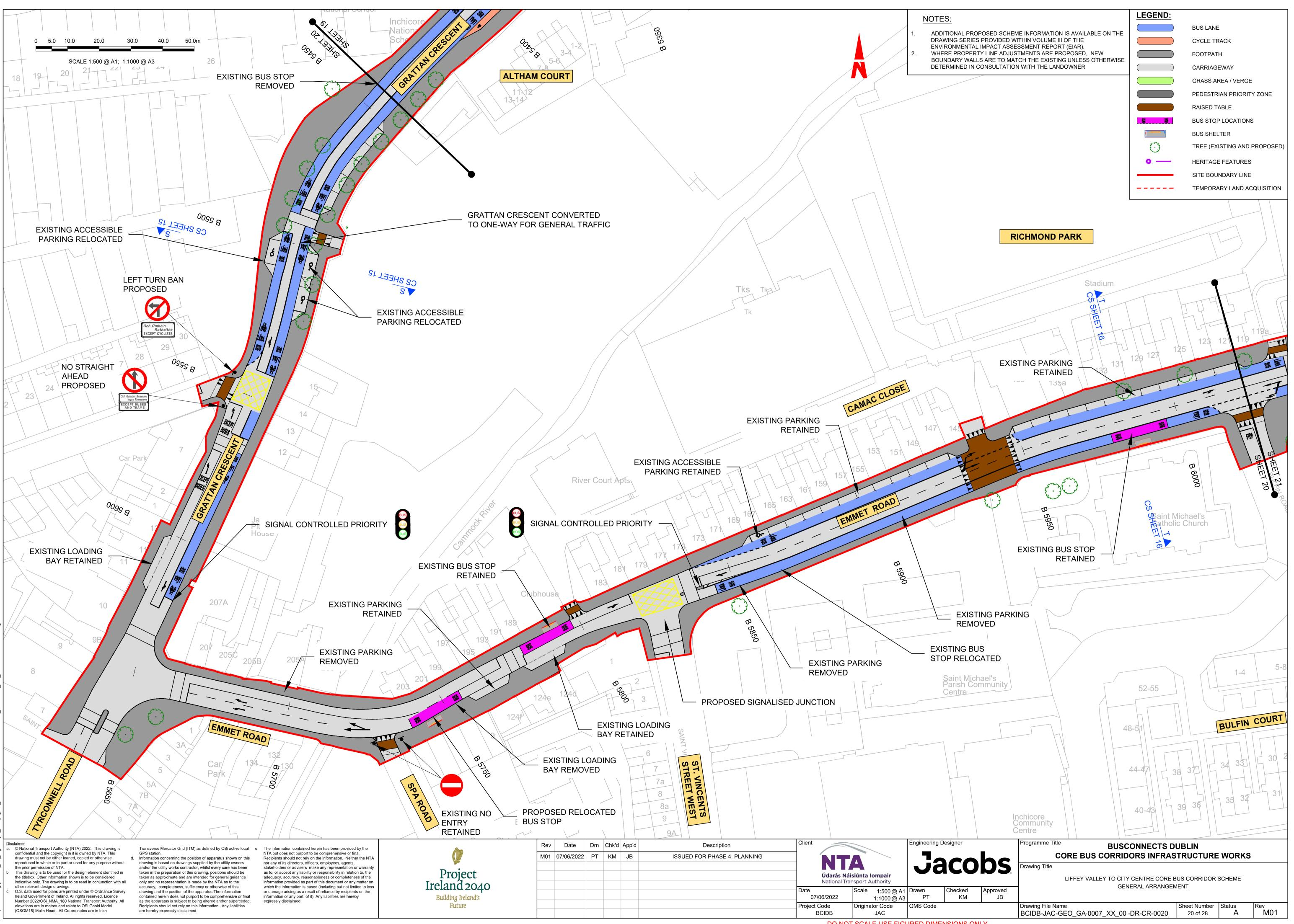
	Rev	Date	Drn	Chk'd	App'd	Description	Client			Engineering D	esigner
	M01	07/06/2022	PT	KM	JB	ISSUED FOR PHASE 4: PLANNING	_	NT	A	Ja	CO
40									siúnta Iompair nsport Authority		
40							Date 07/	06/2022	Scale 1:500 @ A1 1:1000 @ A3		Checked KM
							Project (B	Code 3CIDB	Originator Code JAC	QMS Code	

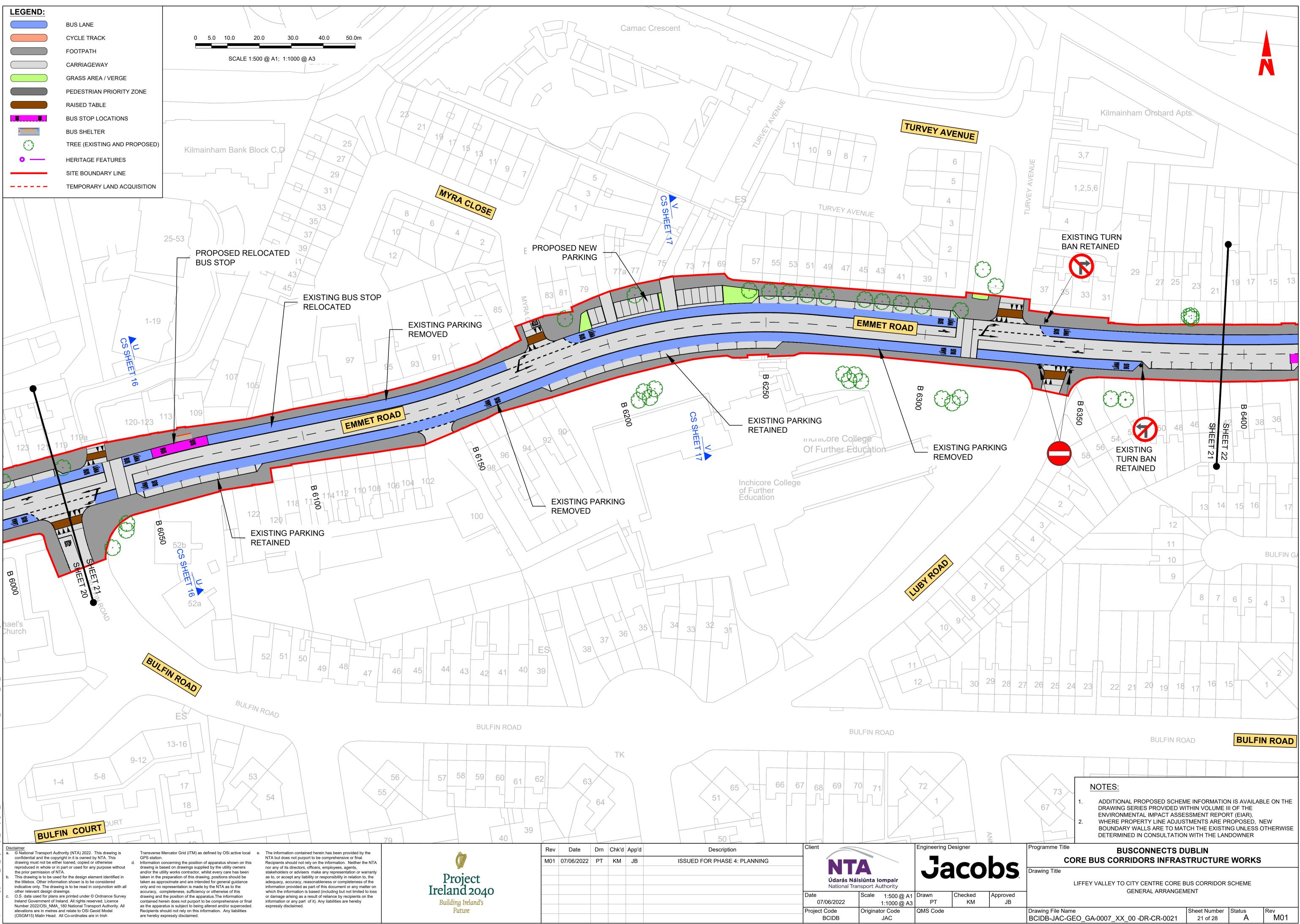


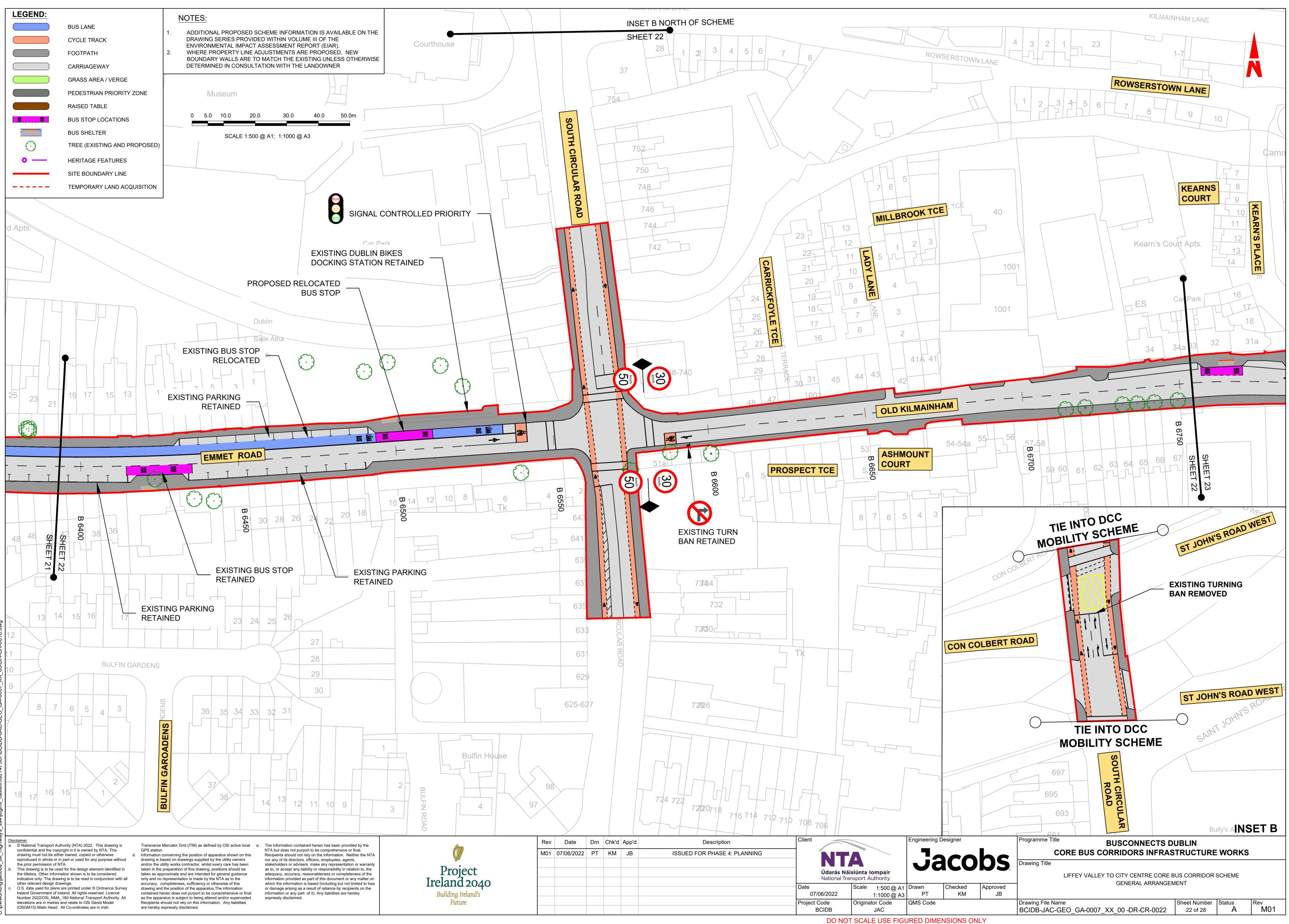
Rev	Date	Drn	Chk'd	App'd	Description	Client				Engineering D	esigner
M01	07/06/2022	PT	KM	JB	ISSUED FOR PHASE 4: PLANNING		NT	Δ		-12	
							Údarás Nái National Trai				
						Date 07	/06/2022	Scale	1:500 @ A1 1:1000 @ A3	Drawn PT	Checked KM
						Project I	Code BCIDB	Originat	or Code JAC	QMS Code	

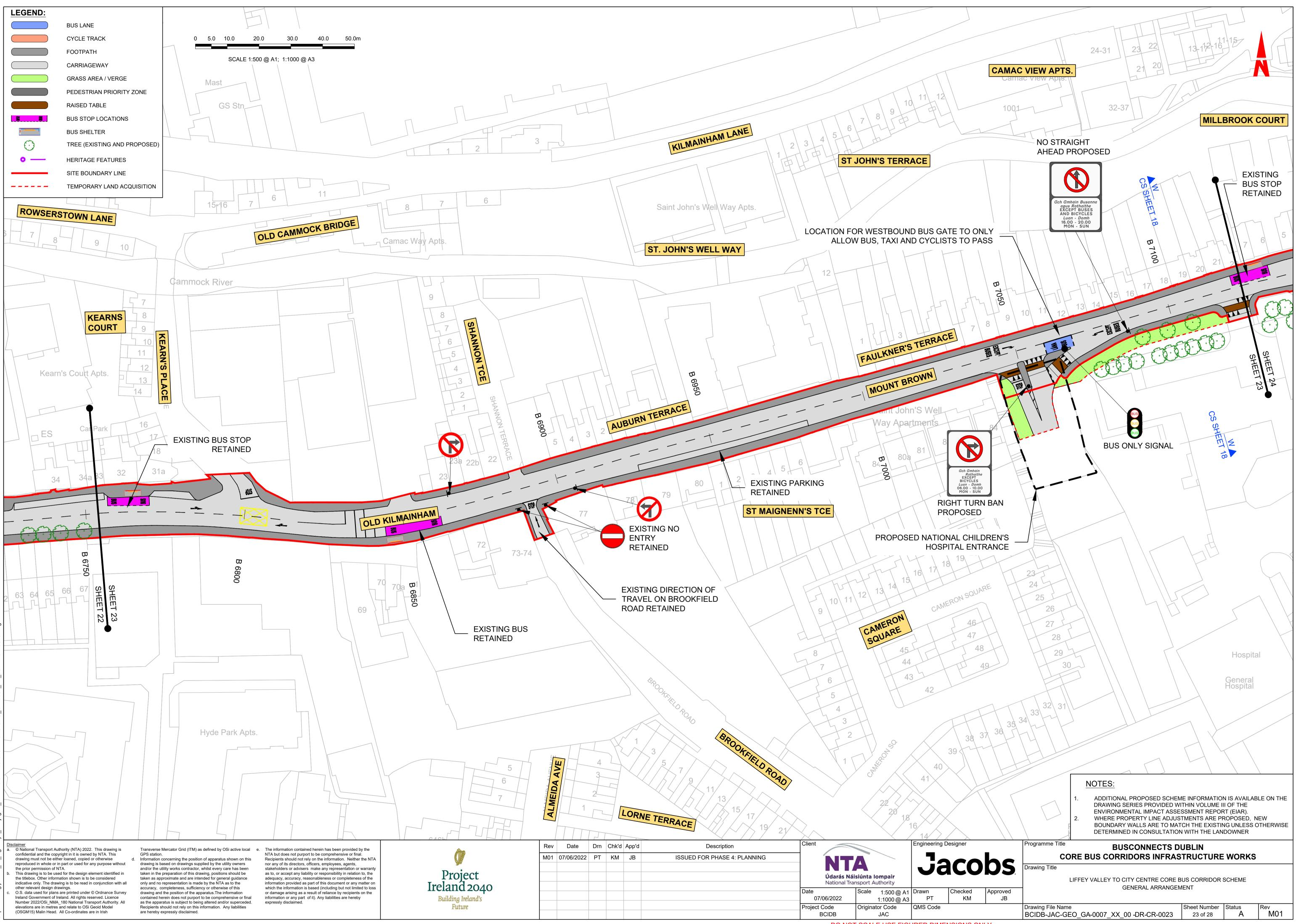


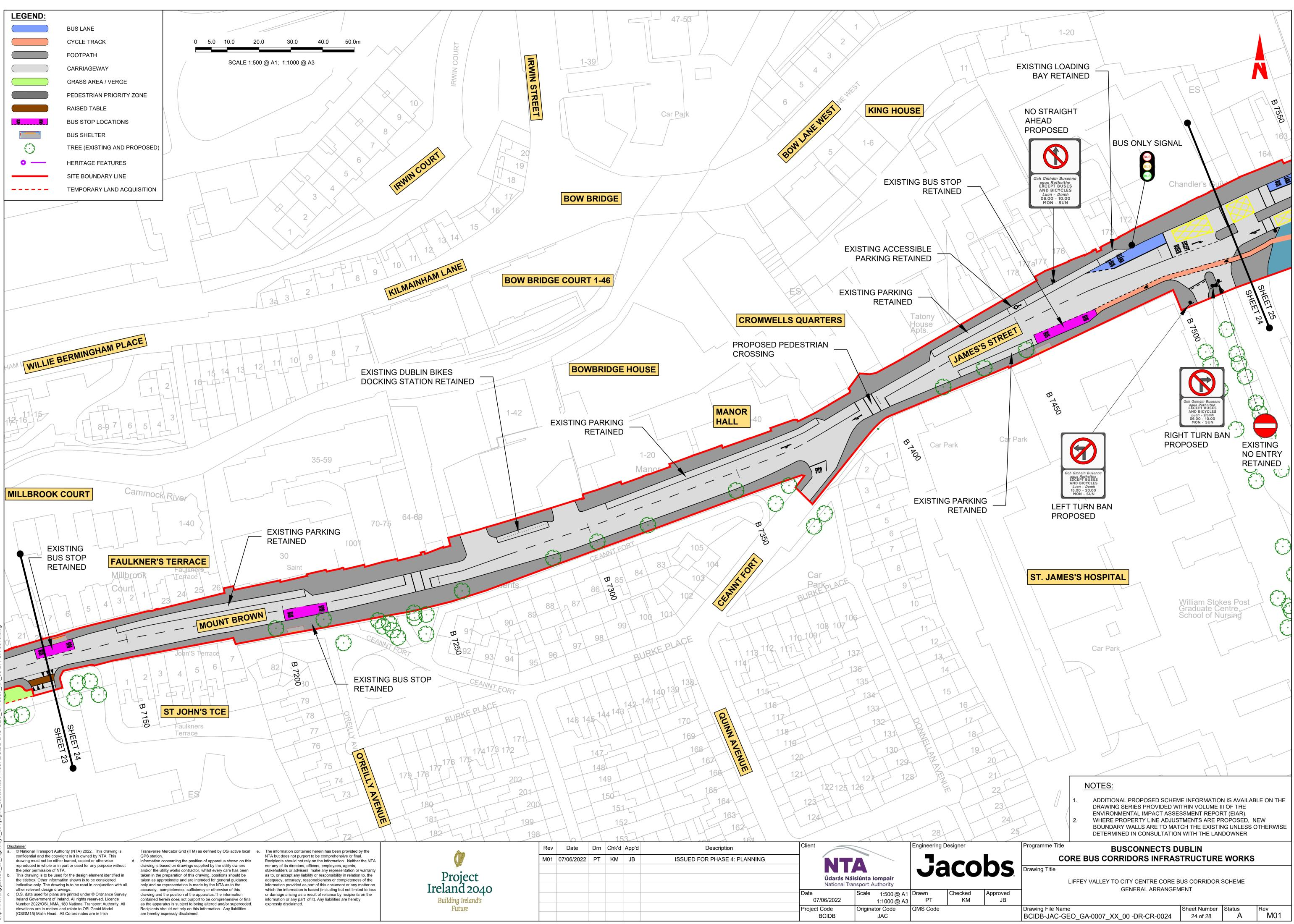


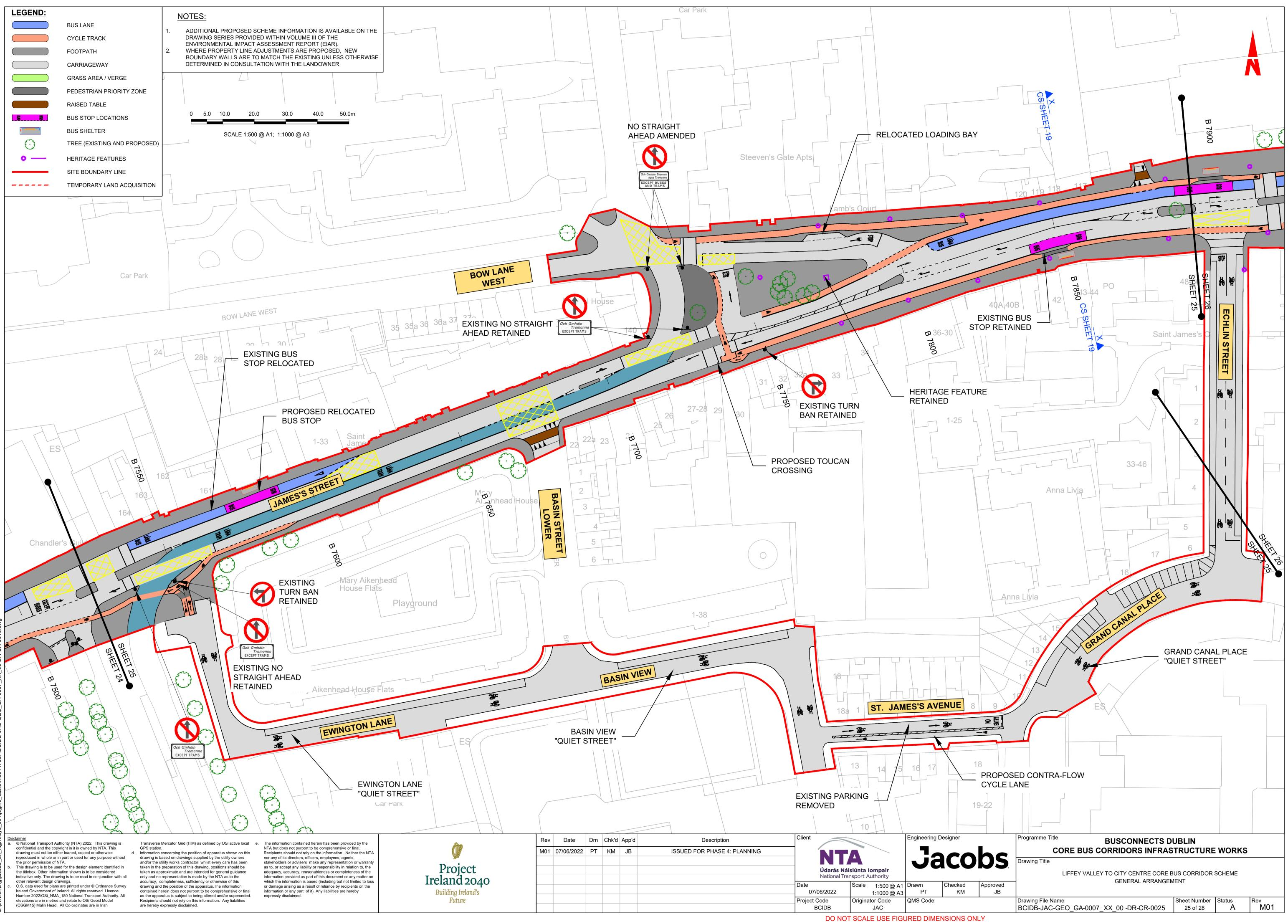


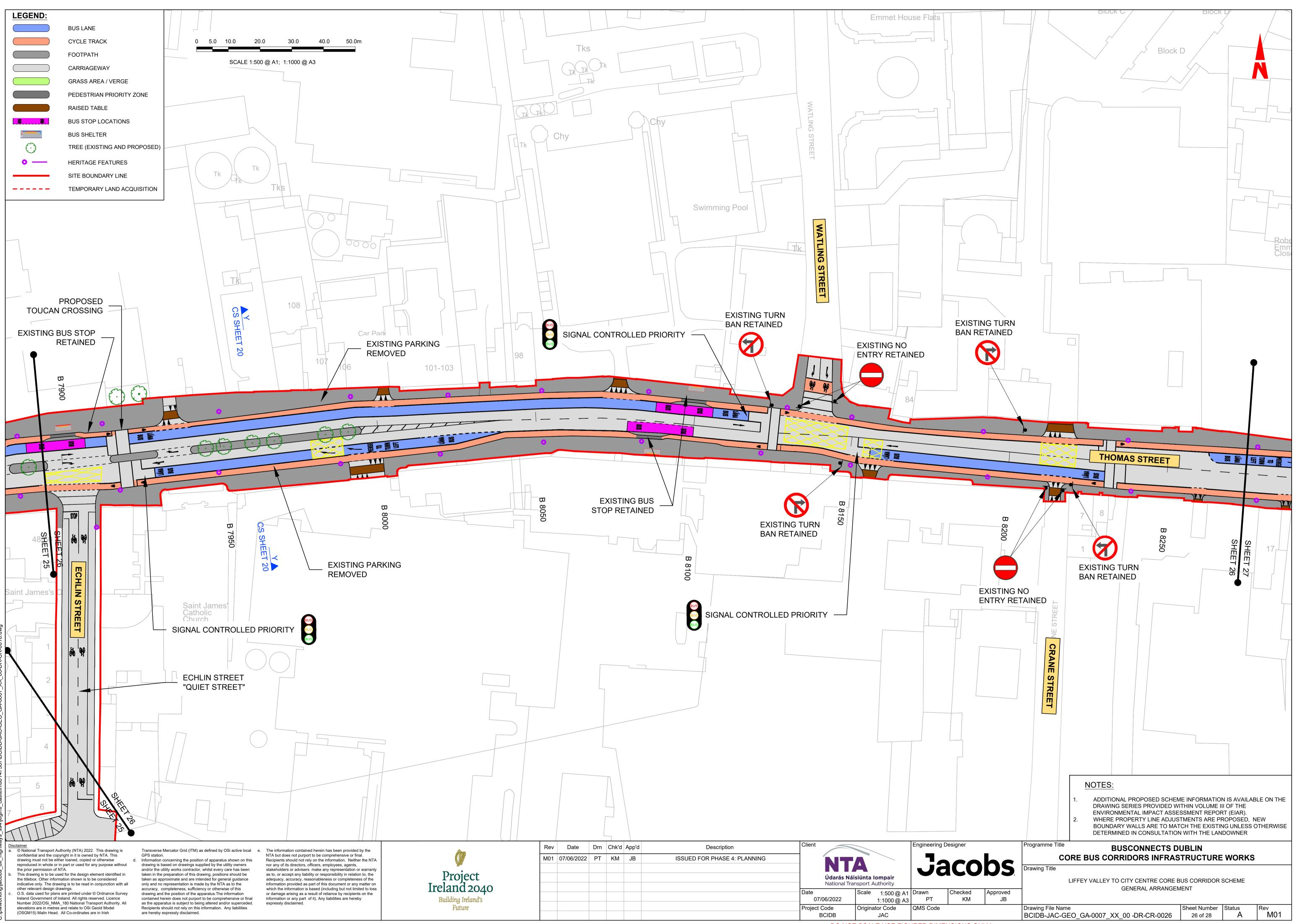


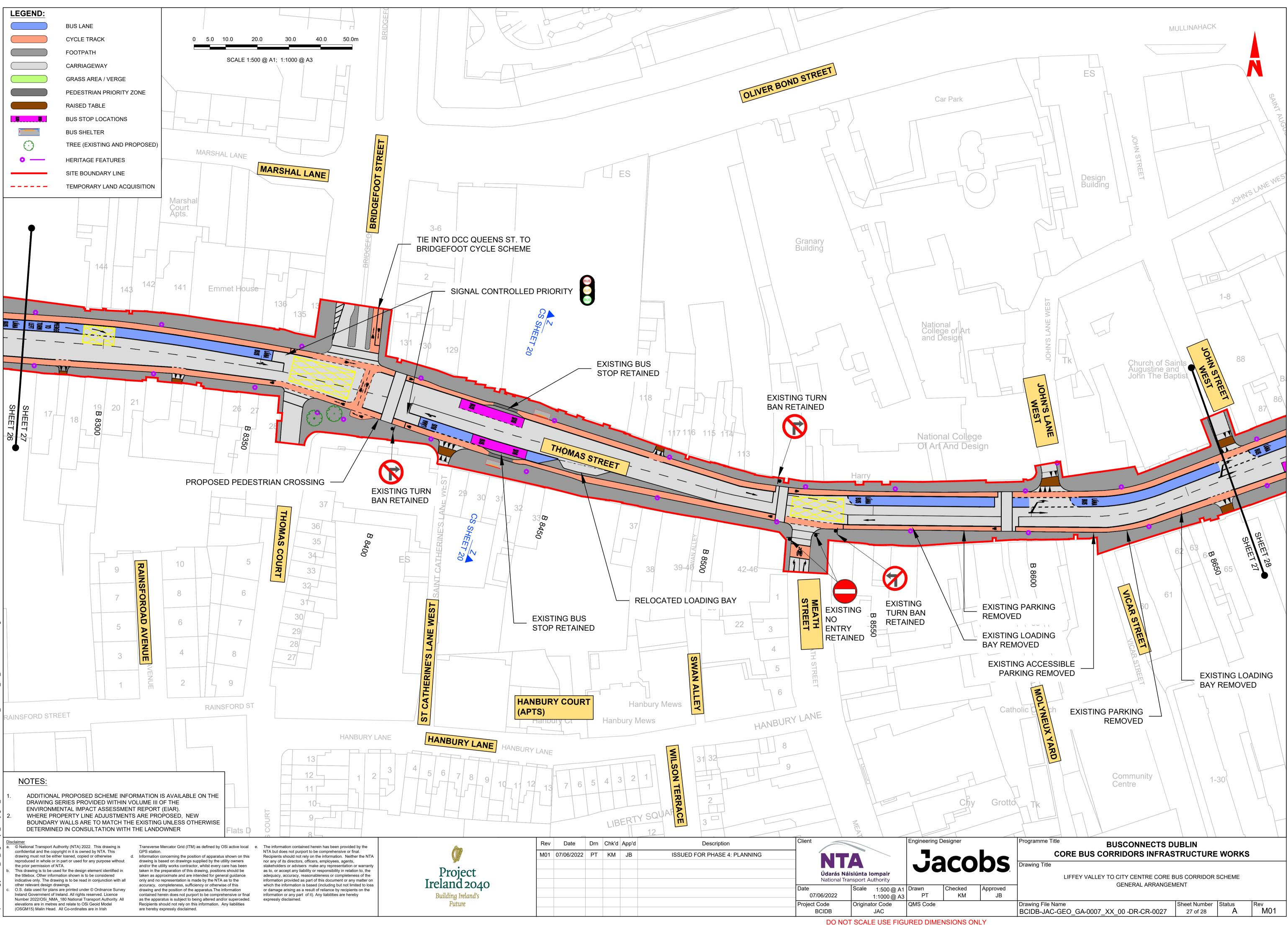


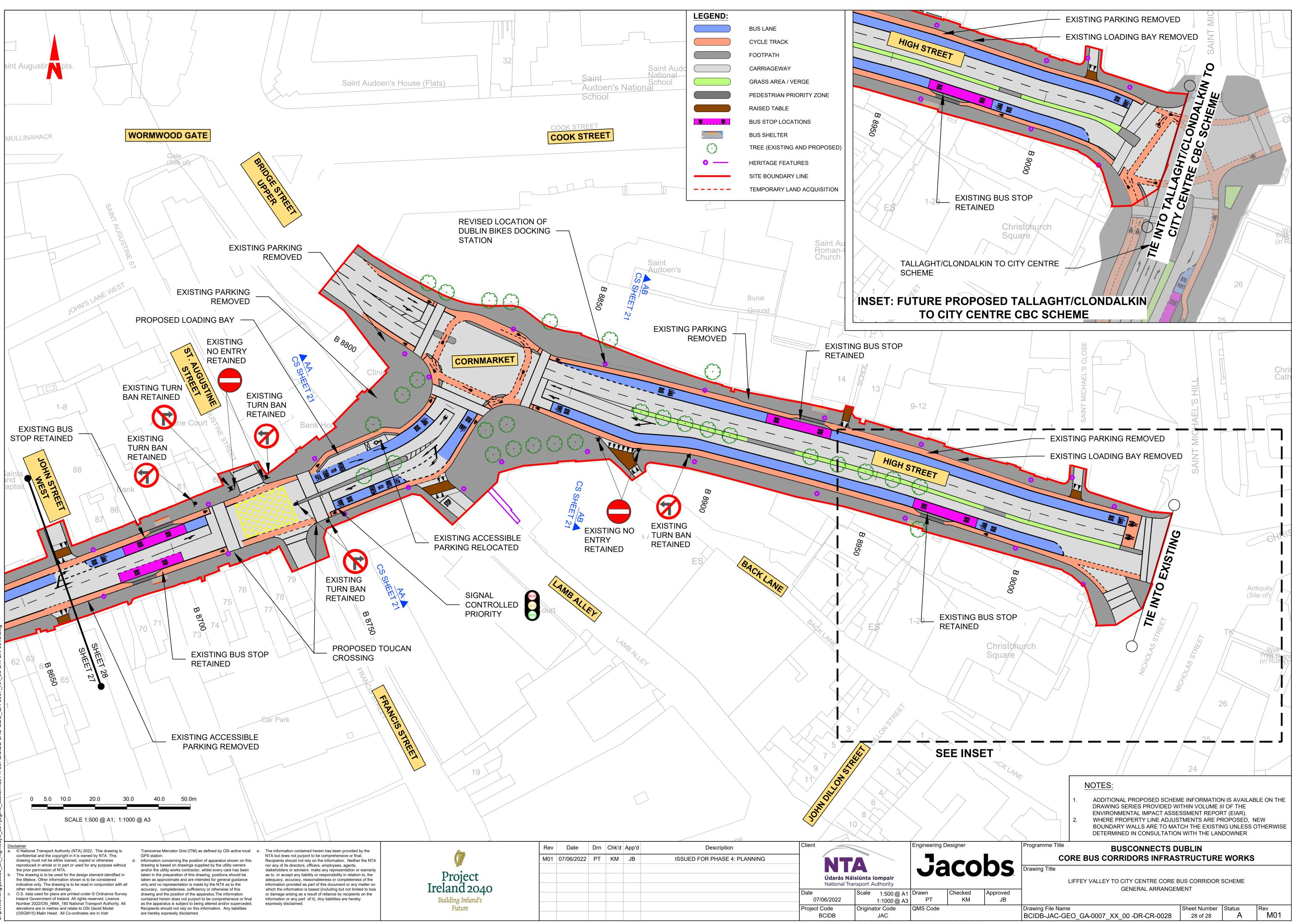
















National Transport Authority Dún Scéine Harcourt Lane Dublin 2 D02 WT20





Project Ireland 2040 Building Ireland's Future